JUNIOR LYCEUM ANNUAL EXAMINATIONS 2011

Directorate for Quality and Standards in Education **Educational Assessment Unit**

FORM 5

GEOGRAPHY (OPTION)

StudentBounts.com TIME: 1h 45min

Name:

Class:

N.B. Answer all questions. Read carefully all the instructions for each question and use good English. The use of blank paper, pieces of string and calculators is allowed.

1. Study figure 1, Ordnance Survey map Malta West, of 1:25000 or 4cm = 1 km and answer the following questions:

a.	What compass direction is the village of Żebbiegħ from Mġarr?	(1)			
b.	In which grid square (4 figure reference) is the western part of Mgarr situated?	_(1)			
c.	Give the 6 figure grid reference of the highest spot in Il-Hotba ta' San Martin?	_(1)			
d.	d. What is the straight line distance in kilometres or metres between Ras il-Wahx (39577				
	il-Pellegrin (401758)?	(1)			
e.	What is the distance along the coast between the two same places?	(1)			
f.	What landform can be found on the South coast of Fomm ir-Rih Bay?	(1)			
g.	What landform can be found at Ras il-Pellegrin?	(1)			
h.	It has been light wind from the east for three consecutive days. Would you expect the sea at				
	Fomm ir-Rih to be calm; moderately rough; or very rough?	(1)			
i.	The area in grid square 4274 has few contours and very little grey colour. What do you exped	ct to			
	find there?	(1)			
j.	Mention one historical place or monument shown in the map.	(1)			
k.	In the blank space below, draw a cross-section along the line shown from Pellegrin				
	Trigonometrical Station (401753) to Lippija Tower (411757).	(2)			

cross-section

 Study Figure 2 World Map and then fill in the name of the pla map in the two blank columns according to the following eight 	ace and its relative num at descriptions:	KentBounty.
Description	Name of Place	Num 2
A large biome in the northern continents where millions of coniferous trees form the largest forest.		
A large biome where rainfall and vegetation are very scarce and temperature is very high during the day.		
A large biome where it is hot and rainy all year round. Trees and life are abundant.		
The major European port. Its hinterland includes the Netherlands, Belgium, western Germany and northern France.		
The largest city and port in Australia.		
Asian port on the Equator which lies at the centre of trade routes in the East and handles most cargo in the world.		
Large island in the northern Atlantic Ocean famous for its volcanoes and ice sheets.		
The ice-covered land-mass that surrounds the South Pole. Few people live there.		

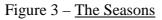
3. In the blank space at the end of each of the following statement write down the type of climate or biome to which it refers. Choose from the following four types: (12 marks)

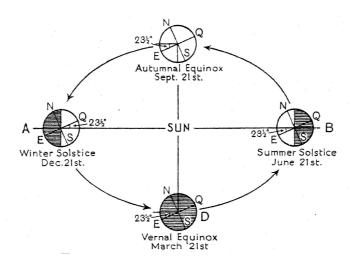
Equatorial Climate (or tropical rainforest) Tropical Continental Climate (or savanna grasslands) Mediterranean Climate Monsoon Climate

- This type of climate lies within the tropics between the desert and the equatorial forest. a.
- b. Summers here are very hot and winters are very warm. There is summer rain and most areas are grassland. __
- In summer this area gets wet, onshore winds that bring about 2000 mm of rain in four months. c.
- d. In this type of climate March to June is very hot and dry; June to October is hot and very wet; October to March is cool and dry.
- The four seasons of the temperate lands are unknown here since it is hot and wet all year round. e.
- f. Rain of the thunderstorm type falls on most days of the year, usually in the afternoon.
- The weather here is hot and dry in summer. g.
- h. Vegetation here includes cork oak, figs, olives, myrtle, laurels and oleanders.

www.StudentBounty.com Homework Help & Pastpapers

- The forest here has a closely interlocked canopy of tree crowns, some of which are i. rosewood, greenheart, balsa, rubber and cacao.
- StudentBounty.com Central Chile, California, South-west Australia and South Australia's coast have this type of j. climate.
- k. The heavy summer rain such as in North-east India and Myanmar produces a rich forest of ficus and teak.
- This type of climate is also called Sudan type. This biome is well-known for the baobab tree 1. and the large animal predators.
- Study the following Figure 3 The Seasons, then answer the following questions briefly: 4.





The earth turns on its axis once every 24 hours. What is this movement called? a.

(2)

What is the main effect of the earth's turning on its own axis? _____.(1) b. i.

_(1)

(2)

How does this come about? ii.

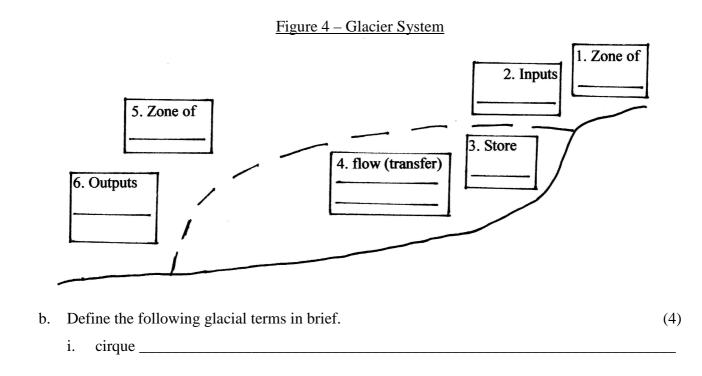
How many days does the earth take to complete one revolution or orbit around the sun? c. ____(1)

- d. By how many degrees is the angle of the earth's axis tilted from the perpendicular to the 'plane of the ecliptic'? _____(1)
- Give two effects of the revolution of the earth around the sun and the tilt of the axis together. e.

f. In the space below draw a simple diagram to show why in Malta, or in the northern in general, we get longer days and shorter nights in June.

5a. Complete the diagram in Figure 4 to show a glacier system.

(6 marks)



ii. arête _____

iii. truncated spurs _____

iv. moraine _____

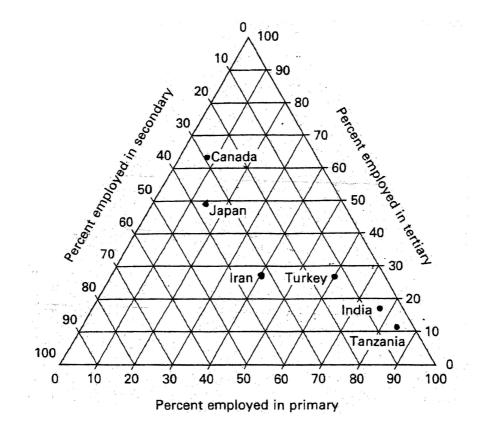
StudentBounty.com 6a. Explain what each of these terms means. For the first three, give one example of each

- i. primary industry _____
- ii. secondary industry _____
- iii. tertiary industry _____
- iv. deindustrialisation _____
- b. Study the triangular graph Figure 5 below, showing percentage of workers in each of the three main sectors of industry in selected countries and then fill the information about the percentage of workers in the 3 countries listed in the table hereunder according to sector or type. (3)

(1)

	Percentag	ge workers	
Country	% primary	% secondary	% tertiary
Canada			
Iran			
Tanzania			

Figure 5 – Percentage workers by type of industry



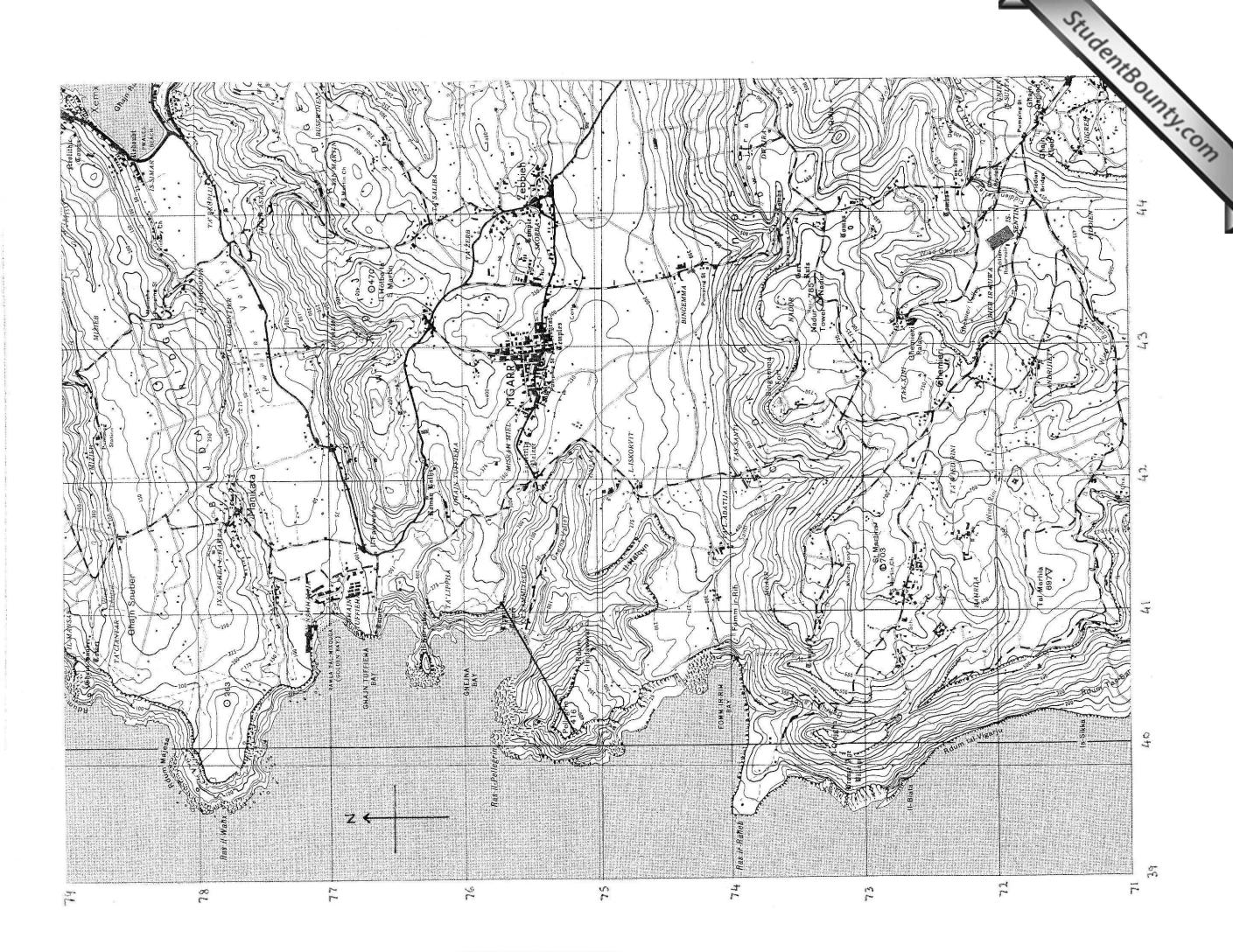
www.StudentBounty.com iomework Help & Pastpapers

	What does the term multinational (or transnational) company mean?	20.
	What does the term multinational (or transnational) company mean? Give the name of two multinational companies. Give two reasons why multinational companies locate in different places.	~
	Give two reasons why multinational companies locate in different places.	(2)
	Give two advantages of having multinational companies in the country.	_(2)
	Give two disadvantages of having multinational companies in the country.	_(2)
		(2)
	Define the term ecosystem.	
	Name any two components of the non-living environment of an ecosystem.	_(2)
		(2)
	Why is the ecosystem under a leaf or stone called 'micro level ecosystem'?	_(1)
	Below is a simple flow diagram of transfers of energy in an ecosystem. Fill in the 4 blank labels.	_(1) (4)
	Figure 6 – Transfers of Energy in an Ecosystem	
	Figure $\beta - \frac{1}{1}$ Transfers of Energy in an Ecosystem	
r		
ι.	What is <i>deforestation</i> ?	_ (1)
	Give two main reasons for deforestation within the Amazon rainforest.	(2)
	Give three simple ways by which a person can help lessen deforestation.	(6)

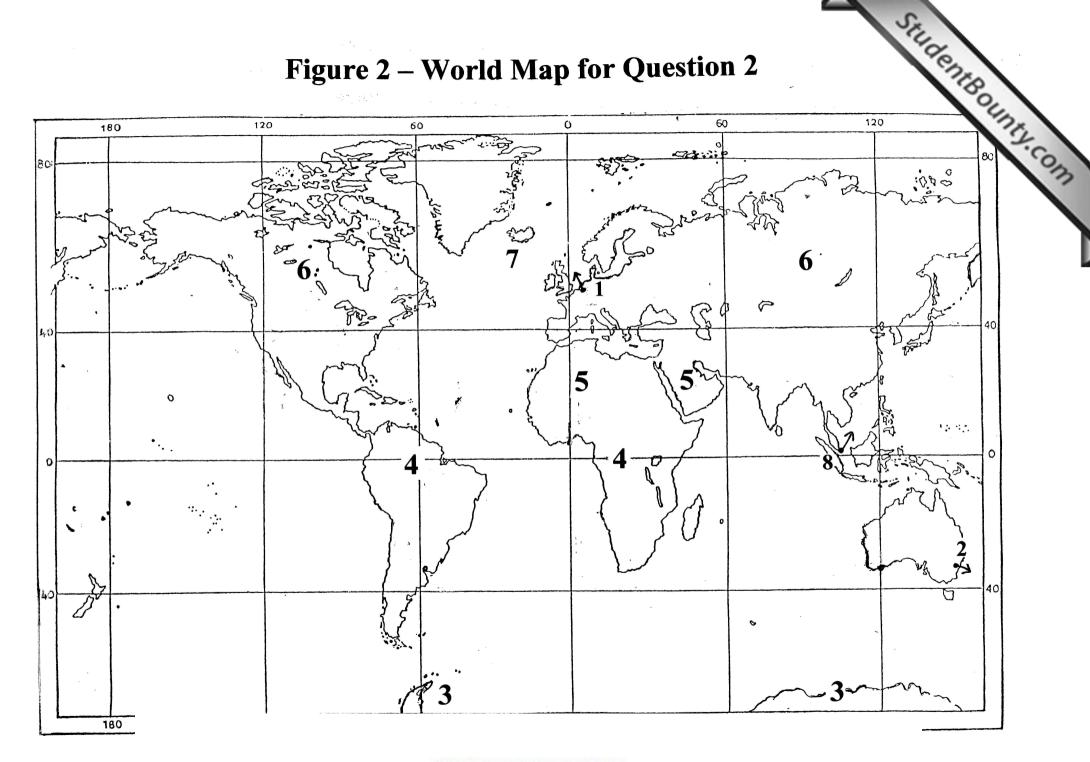
www.StudentBounty.com Homework Help & Pastpapers

n cool Kry K WEST 500 11 - O.S.Map MALTA 100 Km) **Encount** ALC: NO (4 cm)**Enterine** for Question 1:25,000 harmet I Jane I Scale

dies.



www.StudentBounty.com Homework Help & Pastpapers



www.StudentBounty.com Homework Help & Pastpapers