DIRECTORATE FOR QUALITY AND STANDARDS IN EDUCATION Department for Curriculum Management and eLearning Educational Assessment Unit Annual Examinations for Secondary Schools 2012

FORM 4 GEOGRAPHY (GENERAL)

Name: _____

Class:

Answer all questions in the space provided.

 (a) Use the world map on page 5 to name the seas lettered A and B. Choose from: North Sea, Arabian Sea, Coral Sea, Mediterranean Sea, Aral Sea.

(2)

StudentBounty.com

(b) The countries listed below have their coastline touching either the North Sea or the Mediterranean Sea. Place the countries that have a coastline with the North Sea in the first column and those touching the Mediterranean Sea in the second column.

Malta, Greece, Denmark, Netherlands, Italy, Great Britain

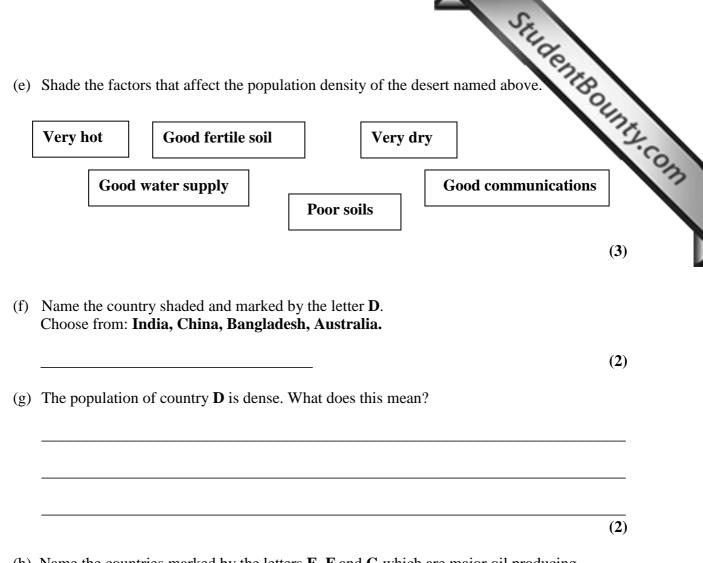
North Sea	Mediterranean Sea

(3)

(c) List **four** ways how the North Sea is being polluted.

(4)

(d) Underline the desert marked by the letter C on the world map on page 5.
 Choose from: Namib Desert, Australian Desert, Sahara Desert, Arabian Desert. (2)



(h) Name the countries marked by the letters E, F and G which are major oil producing countries. Choose from: Libya, Canada, Egypt, USA (Alaska), Mexico, Indonesia, Australia, Jamaica.

Ε	
F	
G	

(3)

(i) Why, do you think, is it difficult to drill for oil in the country marked by the letter G? Tick (\checkmark) the correct answer.

Drilling for oil is difficult because of dense tropical forests.	
Drilling for oil is difficult because it is found in residential areas where people live.	
Drilling for oil is difficult because the ground is frozen.	
Drilling for oil is difficult as the temperatures are very hot during the day.	

- (i) Why, do you think, is it difficult to drill for oil in the country marked by the lettick (✓) the correct answer.
 Drilling for oil is difficult because of dense tropical forests.
 Drilling for oil is difficult because it is found in residential areas where people live.
 Drilling for oil is difficult because the ground is frozen.
 Drilling for oil is difficult as the temperatures are very hot during the day.
- (k) Name **two** ways by which oil can be transported from one country to another.
- (l) What do we call the structure seen in the photo below?




(m) What are these structures used for?

(2)

(1)

(2)

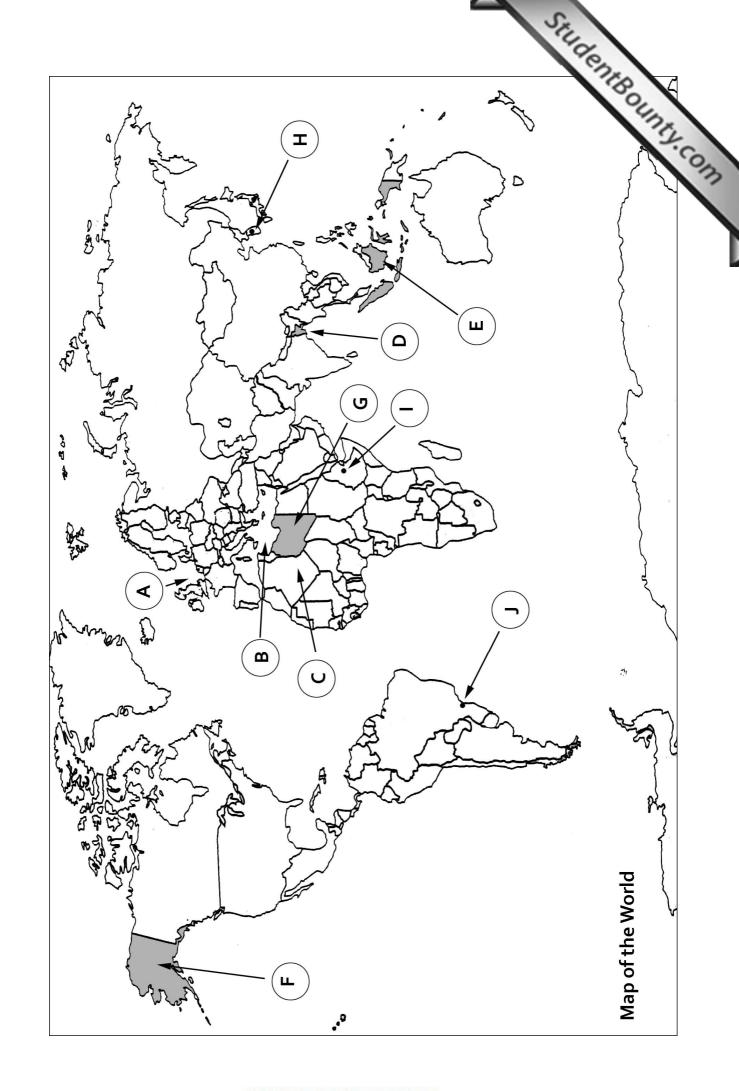


Addis Ababa, Seoul, Madras, Mexico City, São Paulo.

Н	
Ι	
J	

(3)

- (p) Which city mentioned in the list in question (o) above is found in South America?
- (1)
- (q) Explain why cities such as the ones named in question (o) above are growing at a very fast rate.




www.StudentBounty.com Homework Help & Pastpapers

Complete these sentences on the process of weathering by using the following				
Complete these sentences on the process of weathering by using the following contracts, expands, cooled, onion, desert, roots, acid, statues, plants, water				
Onion-skin weathering is very common in areas where the rock				
is repeatedly heated and As the rock is heated i				
, while as it cools it When this i				
repeated over and over again, small pieces of the rock surface start to peel like the skin or				
an				
Chemical weathering is caused by which contains small				
amounts of As a result of chemical weathering				
usually become pitted and in time are worn away.				
Biological weathering is caused by the action of animals and				

(b) By means of labelled diagrams, show how **freeze-thaw weathering** can break up rocks.

(on

3. Look carefully at the photo below. It shows a river moving along its course.



(a) Name **four** ways how rivers can be useful to people.

(b) Describe how the river seen in the picture can erode and move material downstream.

(4)


- (c) Write the correct geographical term next to each description. Choose from: river source, river mouth, V-shaped valley, U-shaped valley, r river banks, waterfall, meander.

 Where a river starts.

 The shape of a river valley in its upper course.

 The bottom of a river channel.

 The sides of a river channel.
- 4. Look carefully at the photos below.



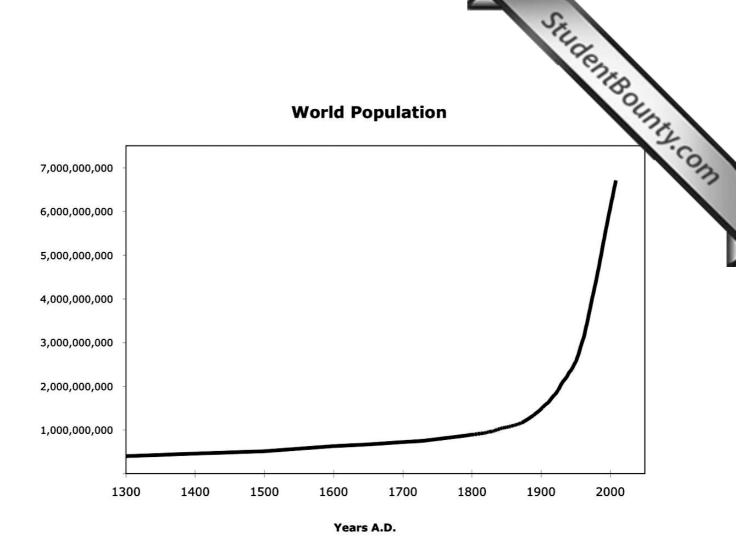
www.StudentBounty.com Homework Help & Pastpapers

"JentBounty.com (a) Name the natural resource that is being quarried. (b) Under which sector of the economy does this occupation fall? Choose from: Primary, Secondary or Tertiary Industry. (2)(c) Why is such an industry important to the economy of Malta? (2) (d) List two ways how the quarry seen in the picture can create negative effects to the environment and to the people living close by. (4) 5. (a) What is a **renewable source** of energy? (2) (b) Name two renewable sources of energy that can easily be used in Malta. (2)

StudentBounty.com (c) What is **hydro-electricity** and why cannot such a source of power be used in M (4) (d) Why, do you think, is the government of Malta encouraging the local population to buy and install renewable sources of energy? (4)

- 6. Look carefully at the graph on page 11 entitled **World Population** showing how the world population changed over time. (Note that 1,000,000,000 = 1 billion)
 - (a) Underline the correct word from the brackets to describe the population of the world.
 - (i) The population of the world is (increasing, decreasing, stable).
 - (ii) There were less than 1,000,000,000 people in the year (**2000, 1994, 1500**).
 - (iii) In recent years the population of the world is growing at a (slow, fast, medium) rate.
 - (iv) In 1850 there were (1, 3, 6) billion people living on this planet and now it is over (6, 8, 9) billion.

(5)



(b) Tick (\checkmark) whether the following statements about population are true or false.

		True	False
i.	Population is growing at a very fast rate in developing countries.		
ii.	The death rate is the number of people who die in a year.		
iii.	If the birth rate and the death rate of a country are the same, then the population will grow.		
iv.	Population increases if the death rate is higher than the birth rate.		
v.	In developed countries the population is growing at a very slow rate.		

