SECONDARY SCHOOLS ANNUAL EXAMINATIONS 2003

Educational Assessment Unit – Education Division

Work out ALL questions. All answers should be written on this paper. 1. a. Study the world map. Suitable words correspond to the numbers shown on the map. Underline the correct answer. River 1 (Amazon, Nile, Murray-Darling) Continent 2 (Europe, Asia, Africa) Country 3 (Bangladesh, Japan, Russia) River 4 (Rhine, Mississippi, St.Lawrence) Continent 5 (America, Europe, Australia) Country 6 (Egypt, Libya, Algeria) River 7 (Congo, Ganges, Yangtse) Country 8 (Malta, Italy, England) Longitude 9 (Prime Meridian, Equator, Arctic Circle) Latitude 10 (Tropic of Cancer, Equator, International Date Line) (10 marks) b. On the map itself draw the following lines of latitude and longitude. Line of Latitude 40° S Line of Longitude 120° E Line of Longitude 140° W (4 marks)	FORM 3		GEO	GRAPHY (General)	Time	1hr 30mins	
1. a. Study the world map. Suitable words correspond to the numbers shown on the map. Underline the correct answer. River 1 (Amazon, Nile, Murray-Darling) Continent 2 (Europe, Asia, Africa) Country 3 (Bangladesh, Japan, Russia) River 4 (Rhine, Mississippi, St.Lawrence) Continent 5 (America, Europe, Australia) Country 6 (Egypt, Libya, Algeria) River 7 (Congo, Ganges, Yangtse) Country 8 (Malta, Italy, England) Longitude 9 (Prime Meridian, Equator, Arctic Circle) Latitude 10 (Tropic of Cancer, Equator, International Date Line) (10 marks) b. On the map itself draw the following lines of latitude and longitude. Line of Latitude 40° S Line of Longitude 120° E Line of Longitude 140° W (4 marks)	NAME	:		CLA	.SS:		
the map. Underline the correct answer. River 1 (Amazon, Nile, Murray-Darling) Continent 2 (Europe, Asia, Africa) Country 3 (Bangladesh, Japan, Russia) River 4 (Rhine, Mississippi, St.Lawrence) Continent 5 (America, Europe, Australia) Country 6 (Egypt, Libya, Algeria) River 7 (Congo, Ganges, Yangtse) Country 8 (Malta, Italy, England) Longitude 9 (Prime Meridian, Equator, Arctic Circle) Latitude 10 (Tropic of Cancer, Equator, International Date Line) (10 marks) b. On the map itself draw the following lines of latitude and longitude. Line of Latitude 40° N Line of Latitude 40° S Line of Longitude 120° E Line of Longitude 140° W (4 marks)	Work o	out ALL questio	ons. All answe	ers should be written on this	paper.		
Continent 2 (Europe, Asia, Africa) Country 3 (Bangladesh, Japan, Russia) River 4 (Rhine, Mississippi, St.Lawrence) Continent 5 (America, Europe, Australia) Country 6 (Egypt, Libya, Algeria) River 7 (Congo, Ganges, Yangtse) Country 8 (Malta, Italy, England) Longitude 9 (Prime Meridian, Equator, Arctic Circle) Latitude 10 (Tropic of Cancer, Equator, International Date Line) (10 marks) b. On the map itself draw the following lines of latitude and longitude. Line of Latitude 40° N Line of Latitude 40° S Line of Longitude 120° E Line of Longitude 140° W (4 marks)	1. a.	· · · · · · · · · · · · · · · · · · ·					
Country 3 (Bangladesh, Japan, Russia) River 4 (Rhine, Mississippi, St.Lawrence) Continent 5 (America, Europe, Australia) Country 6 (Egypt, Libya, Algeria) River 7 (Congo, Ganges, Yangtse) Country 8 (Malta, Italy, England) Longitude 9 (Prime Meridian, Equator, Arctic Circle) Latitude 10 (Tropic of Cancer, Equator, International Date Line) (10 marks) b. On the map itself draw the following lines of latitude and longitude. Line of Latitude 40° N Line of Latitude 40° S Line of Longitude 120° E Line of Longitude 140° W (4 marks)		River 1	(Amazo	n, Nile, Murray-Darling)			
River 4 (Rhine, Mississippi, St.Lawrence) Continent 5 (America, Europe, Australia) Country 6 (Egypt, Libya, Algeria) River 7 (Congo, Ganges, Yangtse) Country 8 (Malta, Italy, England) Longitude 9 (Prime Meridian, Equator, Arctic Circle) Latitude 10 (Tropic of Cancer, Equator, International Date Line) (10 marks) b. On the map itself draw the following lines of latitude and longitude. Line of Latitude 40° N Line of Latitude 40° S Line of Longitude 120° E Line of Longitude 140° W (4 marks)		Continent 2	(Europe	e, Asia, Africa)			
Continent 5 (America, Europe, Australia) Country 6 (Egypt, Libya, Algeria) River 7 (Congo, Ganges, Yangtse) Country 8 (Malta, Italy, England) Longitude 9 (Prime Meridian, Equator, Arctic Circle) Latitude 10 (Tropic of Cancer, Equator, International Date Line) (10 marks) b. On the map itself draw the following lines of latitude and longitude. Line of Latitude 40° N Line of Latitude 40° S Line of Longitude 120° E Line of Longitude 140° W (4 marks)		Country 3	(Bangla	desh, Japan, Russia)			
Country 6 (Egypt, Libya, Algeria) River 7 (Congo, Ganges, Yangtse) Country 8 (Malta, Italy, England) Longitude 9 (Prime Meridian, Equator, Arctic Circle) Latitude 10 (Tropic of Cancer, Equator, International Date Line) (10 marks) b. On the map itself draw the following lines of latitude and longitude. Line of Latitude 40° N Line of Latitude 40° S Line of Longitude 120° E Line of Longitude 140° W (4 marks)		River 4	(Rhine,	Mississippi, St.Lawrence)			
River 7 (Congo, Ganges, Yangtse) Country 8 (Malta, Italy, England) Longitude 9 (Prime Meridian, Equator, Arctic Circle) Latitude 10 (Tropic of Cancer, Equator, International Date Line) (10 marks) b. On the map itself draw the following lines of latitude and longitude. Line of Latitude 40° N Line of Latitude 40° S Line of Longitude 120° E Line of Longitude 140° W (4 marks)		Continent 5	(Americ				
Country 8 (Malta, Italy, England) Longitude 9 (Prime Meridian, Equator, Arctic Circle) Latitude 10 (Tropic of Cancer, Equator, International Date Line) (10 marks) b. On the map itself draw the following lines of latitude and longitude. Line of Latitude 40° N Line of Latitude 40° S Line of Longitude 120° E Line of Longitude 140° W (4 marks)		Country 6	(Egypt,	,			
Longitude 9 (Prime Meridian, Equator, Arctic Circle) Latitude 10 (Tropic of Cancer, Equator, International Date Line) (10 marks) b. On the map itself draw the following lines of latitude and longitude. Line of Latitude 40° N Line of Latitude 40° S Line of Longitude 120° E Line of Longitude 140° W (4 marks)		River 7	(Congo				
Latitude 10 (Tropic of Cancer, Equator, International Date Line) (10 marks) b. On the map itself draw the following lines of latitude and longitude. Line of Latitude 40° N Line of Latitude 40° S Line of Longitude 120° E Line of Longitude 140° W (4 marks)		Country 8	(Malta,	(Malta, Italy, England)			
b. On the map itself draw the following lines of latitude and longitude. Line of Latitude 40° N Line of Latitude 40° S Line of Longitude 120° E Line of Longitude 140° W (4 marks) c. Name the following lines of latitude and longitude.		Longitude 9	(Prime	(Prime Meridian, Equator, Arctic Circle)			
 b. On the map itself draw the following lines of latitude and longitude. Line of Latitude 40° N Line of Latitude 40° S Line of Longitude 120° E Line of Longitude 140° W (4 marks) c. Name the following lines of latitude and longitude. 		Latitude 10	(Tropic	of Cancer, Equator, Interna	ational Date	Line)	
Line of Latitude 40° N Line of Latitude 40° S Line of Longitude 120° E Line of Longitude 140° W (4 marks) c. Name the following lines of latitude and longitude.					(10 marks)		
	b.	Line of Latitud Line of Latitud Line of Longit	de 40º N de 40º S ude 120º E	· ·	Ü) .	
Longitude 180°	C.	Latitude	66½°N	flatitude and longitude.			
Latitude 23½°S							

(9 marks)

d. Fill in the table below by giving the positions of places A, B, C, D, E.

Place	Latitude	Longitude
Α	60 ⁰s	
В		120ºE
С		
D		
E		

(8 marks)

e. Tick (3) the correct box.

The natural hazard that usually occurs in country marked by the number 3 on the map.

Volcanic eruptions	
Flooding	
Drought	
Earthquakes	

(2 marks)

f. Tick (3) the correct box.
A large river that flows through country **6**.

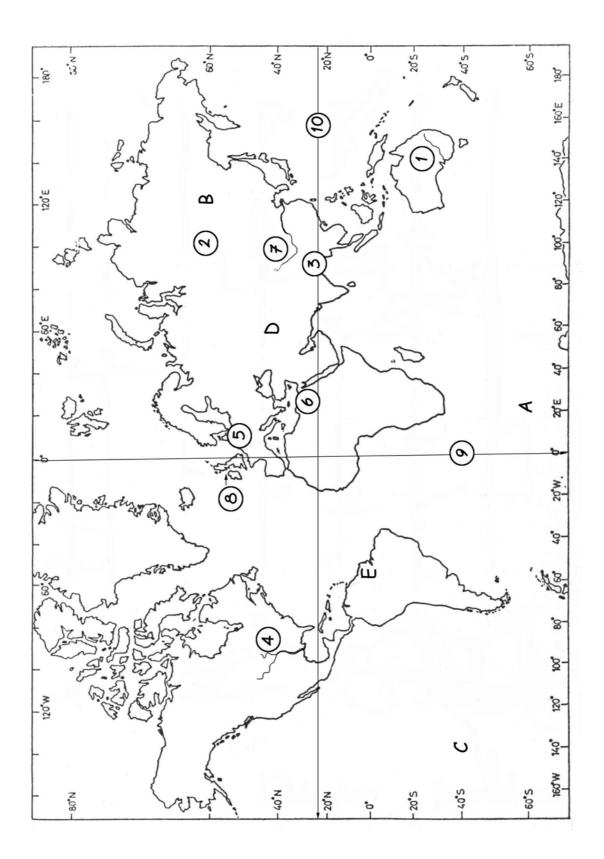
Yangtse	
Amazon	
Mississippi	
Nile	

(2 marks)

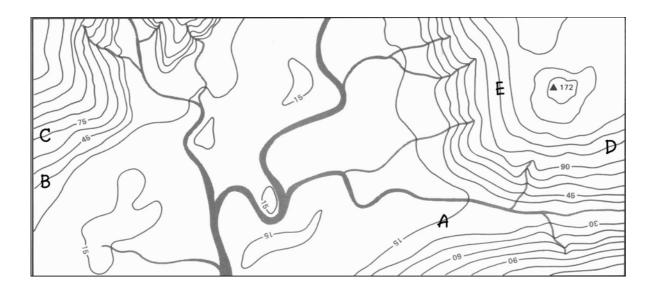
g. Tick (3) the correct box.A large dam found in country 6.

Three Gorges Dam	
Amazon Dam	
High Aswan Dam	
Chadwick Dam	

(2 marks)



2. Study carefully the OS map below.



a. Give the heights of the following places. Choose your answers from those in brackets.

Place A (15, 40, 60) metres

Place B (30, 45, 90) metres

Place C (75, 45, 60) metres

Place D (90, 172, 105) metres

Place E (15, 45, 120) metres (5 marks)

b. Say if the following statements are true or false by ticking (4) the correct box.

	True	False
D is higher than B		
The highest place is 172 metres above sea level		
C and E are at the same height		
A is the lowest place marked by a letter on a map		
The lines drawn on this map are called contours		
Contours show how hot or cold a place is		

(12 marks)

c. On the map itself put the following labels in an appropriate place.a hill top a valley

(4 marks)

3. Fill in the table below by writing the geographical term that explains the description. Choose from the following terms:

habitat linear settlement congestion by-pass meteorology temperature business park microclimate irrigation water-cycle

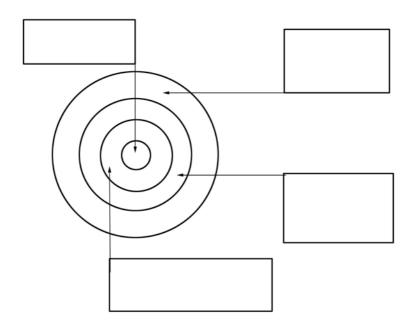
	Description	Geographical term
1	When the climate in a small area is different to the general surroundings.	
2	The never ending movement of water between the sea, the land and the air.	
3	Buildings spread out in a line along a main road, a railway or a river.	
4	The artificial way of watering crops.	
5	A measure of how hot or cold a place is.	
6	The study of the weather.	
7	The home of plants and animals.	
8	A road built around a busy area to avoid traffic jams.	
9	New offices built in pleasant surroundings on the edge of cities.	
10	Overcrowding of roads causing traffic jams.	

(10 marks)

4.	Brie	iefly answer the following questions.				
	(a)	Name the two European countries that are directly linked by the Eurotunnel.				
	(b)	Give two reasons why the Eurotunnel was constructed.				
	(c)	Name two disadvantages of road transport.				
	(d)	Which type of transport is best to carry heavy and bulky goods from Malta to Japan?				
	(e)	What is a nucleated settlement?				

5. Study carefully the diagram below which shows the zones (areas) of a city.

(20 marks)



	Inner City	CBD	Outer Su	ıburb	Inner Suburb
					(4 marks)
` '	Now place the description of e		els in the tab	le below t	to correspond with the
	Large shops				
	Offices				
	Entertainmen	t			
	Large moderr	n houses			
	Small, moder	n industrial est	ates		
	Small shopping	ng centres			
	Open space a	and parks			
	Old houses				
	Industry				
	High rise flats	}			
	Medium-seize	ed semi-detach	ned houses		

(a) Label the four zones by writing each of the following in the correct box.

(8 marks)