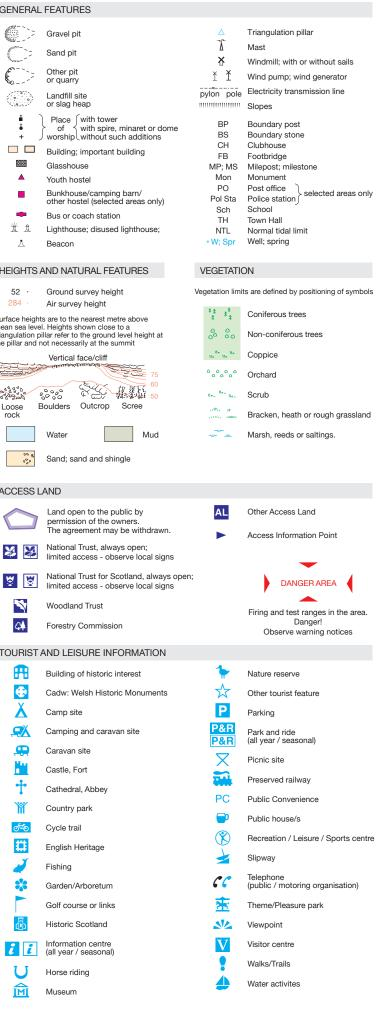
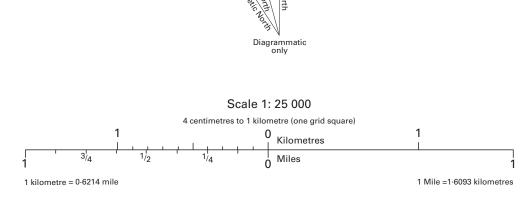


	PATHS Not necessarily rights of way	
M1 or A6(M)	Motorway 📀 Service Area 🔽 Junction	
A 35	Dual carriageway	
A 31(T) or A35	Trunk or Main road	
B 3074	Secondary road	
	Narrow road with passing places	
	Road under construction Road generally more than 4 m wide	
	Road generally less than 4 m wide	
	Other road, drive or track, fenced and unfenced	
$\rightarrow \rightarrow$	Gradient: steeper than 20% (1 in 5)	
Ferry	14% (1 in 7) to 20% (1 in 5) (V) Vehicle; (P) Passenger	
/ /	Path	
RAILWAYS		
	Multiple track Standard	
	Single track ∫ gauge	
	∫ Narrow gauge ∫ Light Rapid Transit System	
1	Road over; road under; level crossing	
antitina		
anilline, annum	Cutting; tunnel; embankment	
•	Station, open to passengers; siding	S n
PUBLIC RIGH	ITS OF WAY Not shown on maps of Scotland	ti ti
	Footpath	11/11
	Bridleway	111
+++++	Byway open to all traffic	
	Road used as a public path	
	n on this map of any other road, track or path	
S IN EVIDENCE OF	the existence of a right of way	
S NO EVIDENCE OF	the existence of a right of way	
OTHER PUBL	IC ACCESS	
OTHER PUBL	IC ACCESS Other routes with public access	
OTHER PUBL	IC ACCESS Other routes with public access of the rights on these routes and the existence of ray be checked with the local highway authority.	
OTHER PUBL	Definition of the rights on these routes and the existence of the rights on these routes and the existence of the right of the local highway authority, based on the best information available.	
OTHER PUBL	IC ACCESS Other routes with public access of the rights on these routes and the existence of ray be checked with the local highway authority. based on the best information available. National Trail / Long Distance Route;	
OTHER PUBL	UC ACCESS Other routes with public access of the rights on these routes and the existence of ray be checked with the local highway authority. based on the best information available. National Trail / Long Distance Route; Recreational route	
OTHER PUBL	IC ACCESS Other routes with public access of the rights on these routes and the existence of ray be checked with the local highway authority. based on the best information available. National Trail / Long Distance Route;	
OTHER PUBL	UC ACCESS Other routes with public access of the rights on these routes and the existence of hay be checked with the local highway authority. based on the best information available. National Trail / Long Distance Route; Recreational route Permitted footpath Permitted bridleway See note below Ileways along which landowners have permitted public	
OTHER PUBL	ACCESS Other routes with public access of the rights on these routes and the existence of hay be checked with the local highway authority. based on the best information available. National Trail / Long Distance Route; Recreational route Permitted footpath Permitted bridleway See note below	
OTHER PUBL	UC ACCESS Other routes with public access of the rights on these routes and the existence of hay be checked with the local highway authority. based on the best information available. National Trail / Long Distance Route; Recreational route Permitted footpath Permitted bridleway See note below Ileways along which landowners have permitted public	
OTHER PUBL	AIC ACCESS Other routes with public access of the rights on these routes and the existence of hay be checked with the local highway authority. based on the best information available. National Trail / Long Distance Route; Recreational route Permitted footpath Permitted bridleway See note below Illeways along which landowners have permitted public not rights of way. The agreement may be withdrawn.	
OTHER PUBL	UC ACCESS Other routes with public access of the rights on these routes and the existence of hay be checked with the local highway authority. based on the best information available. National Trail / Long Distance Route; Recreational route Permitted footpath Permitted bridleway See note below Illeways along which landowners have permitted public not rights of way. The agreement may be withdrawn. Off road cycle routes	
OTHER PUBL	UC ACCESS Other routes with public access of the rights on these routes and the existence of hay be checked with the local highway authority. based on the best information available. National Trail / Long Distance Route; Recreational route Permitted footpath Permitted bridleway See note below Illeways along which landowners have permitted public not rights of way. The agreement may be withdrawn. Off road cycle routes	
OTHER PUBL	AC ACCESS Other routes with public access of the rights on these routes and the existence of hay be checked with the local highway authority. based on the best information available. National Trail / Long Distance Route; Recreational route Permitted footpath Permitted bridleway See note below Heways along which landowners have permitted public not rights of way. The agreement may be withdrawn. Off road cycle routes	
OTHER PUBL	AIC ACCESS Other routes with public access of the rights on these routes and the existence of hay be checked with the local highway authority. based on the best information available. National Trail / Long Distance Route; Recreational route Permitted footpath Permitted footpath Permitted bridleway See note below Ileways along which landowners have permitted public not rights of way. The agreement may be withdrawn. Off road cycle routes National County Constituency (Const),	
OTHER PUBL	ACCESS Other routes with public access of the rights on these routes and the existence of nay be checked with the local highway authority. based on the best information available. National Trail / Long Distance Route; Recreational route Permitted footpath Permitted bridleway See note below Ideways along which landowners have permitted public not rights of way. The agreement may be withdrawn. Off road cycle routes National County Constituency (Const), Electoral Region (ER) or Burgh Const	
OTHER PUBL	ALC ACCESS Other routes with public access of the rights on these routes and the existence of hay be checked with the local highway authority. based on the best information available. National Trail / Long Distance Route; Recreational route Permitted footpath Permitted bridleway See note below Heways along which landowners have permitted public not rights of way. The agreement may be withdrawn. Off road cycle routes National County Constituency (Const), Electoral Region (ER) or Burgh Const Civil Parish (CP) or Community (C)	
OTHER PUBL	AC ACCESS Other routes with public access of the rights on these routes and the existence of nay be checked with the local highway authority. based on the best information available. National Trail / Long Distance Route; Recreational route Permitted footpath Permitted bridleway See note below Illeways along which landowners have permitted public not rights of way. The agreement may be withdrawn. Off road cycle routes S National County Constituency (Const), Electoral Region (ER) or Burgh Const Civil Parish (CP) or Community (C) Unitary Authority (UA), Metropolitan District (Met Dist),	
OTHER PUBL	AC ACCESS Other routes with public access of the rights on these routes and the existence of nay be checked with the local highway authority. based on the best information available. National Trail / Long Distance Route; Recreational route Permitted footpath Permitted bridleway See note below Illeways along which landowners have permitted public not rights of way. The agreement may be withdrawn. Off road cycle routes S National County Constituency (Const), Electoral Region (ER) or Burgh Const Civil Parish (CP) or Community (C) Unitary Authority (UA), Metropolitan District (Met Dist), London Borough (LB) or District	
OTHER PUBL	AC ACCESS Other routes with public access of the rights on these routes and the existence of nay be checked with the local highway authority. based on the best information available. National Trail / Long Distance Route; Recreational route Permitted footpath Permitted bridleway See note below Illeways along which landowners have permitted public not rights of way. The agreement may be withdrawn. Off road cycle routes S National County Constituency (Const), Electoral Region (ER) or Burgh Const Civil Parish (CP) or Community (C) Unitary Authority (UA), Metropolitan District (Met Dist),	
OTHER PUBL	AC ACCESS Other routes with public access of the rights on these routes and the existence of hay be checked with the local highway authority. based on the best information available. National Trail / Long Distance Route; Recreational route Permitted footpath Permitted bridleway See note below Reways along which landowners have permitted public not rights of way. The agreement may be withdrawn. Off road cycle routes National County Constituency (Const), Electoral Region (ER) or Burgh Const Civil Parish (CP) or Community (C) Unitary Authority (UA), Metropolitan District (Met Dist), London Borough (LB) or District National Park boundary	
OTHER PUBL	AC ACCESS Other routes with public access of the rights on these routes and the existence of nay be checked with the local highway authority. based on the best information available. National Trail / Long Distance Route; Recreational route Permitted footpath Permitted bridleway See note below Illeways along which landowners have permitted public not rights of way. The agreement may be withdrawn. Off road cycle routes S National County Constituency (Const), Electoral Region (ER) or Burgh Const Civil Parish (CP) or Community (C) Unitary Authority (UA), Metropolitan District (Met Dist), London Borough (LB) or District	
OTHER PUBL	AC ACCESS Other routes with public access of the rights on these routes and the existence of hay be checked with the local highway authority. based on the best information available. National Trail / Long Distance Route; Recreational route Permitted footpath Permitted bridleway See note below Reways along which landowners have permitted public not rights of way. The agreement may be withdrawn. Off road cycle routes National County Constituency (Const), Electoral Region (ER) or Burgh Const Civil Parish (CP) or Community (C) Unitary Authority (UA), Metropolitan District (Met Dist), London Borough (LB) or District National Park boundary	
OTHER PUBL The exact nature of any restrictions of Alignments are Cootpaths and brid use but which are BOUNDARIES COUNA	AC ACCESS Other routes with public access of the rights on these routes and the existence of hay be checked with the local highway authority. based on the best information available. National Trail / Long Distance Route; Recreational route Permitted footpath Permitted bridleway See note below Ideways along which landowners have permitted public not rights of way. The agreement may be withdrawn. Off road cycle routes S National County Constituency (Const), Electoral Region (ER) or Burgh Const Civil Parish (CP) or Community (C) Unitary Authority (UA), Metropolitan District (Met Dist), London Borough (LB) or District National Park boundary	
OTHER PUBL The exact nature of any restrictions of Alignments are Footpaths and brid use but which are BOUNDARIES H — H ARCHAEOLO ARCHAEOLO ARCHAEOLO	AC ACCESS Other routes with public access of the rights on these routes and the existence of hay be checked with the local highway authority. based on the best information available. National Trail / Long Distance Route; Recreational route Permitted footpath Permitted bridleway See note below Ideways along which landowners have permitted public not rights of way. The agreement may be withdrawn. Off road cycle routes S National County Constituency (Const), Electoral Region (ER) or Burgh Const Civil Parish (CP) or Community (C) Unitary Authority (UA), Metropolitan District (Met Dist), London Borough (LB) or District National Park boundary	
OTHER PUBL The exact nature of any restrictions of Alignments are Cootpaths and brid use but which are BOUNDARIES ARCHAEOLON office × 1066 VILLA Castle	AC ACCESS Other routes with public access of the rights on these routes and the existence of hay be checked with the local highway authority. based on the best information available. National Trail / Long Distance Route; Recreational route Permitted footpath Permitted bridleway See note below Ideways along which landowners have permitted public not rights of way. The agreement may be withdrawn. Off road cycle routes S National County Constituency (Const), Electoral Region (ER) or Burgh Const Civil Parish (CP) or Community (C) Unitary Authority (UA), Metropolitan District (Met Dist), London Borough (LB) or District National Park boundary GICAL AND HISTORICAL INFORMATION Site of antiquity Site of battle (with date) Roman Non-Roman	
OTHER PUBL The exact nature of any restrictions of Alignments are Cootpaths and brid see but which are BOUNDARIES 	AC ACCESS Other routes with public access of the rights on these routes and the existence of hay be checked with the local highway authority. based on the best information available. National Trail / Long Distance Route; Recreational route Permitted footpath Permitted bridleway See note below Ideways along which landowners have permitted public not rights of way. The agreement may be withdrawn. Off road cycle routes S National County Constituency (Const), Electoral Region (ER) or Burgh Const Civil Parish (CP) or Community (C) Unitary Authority (UA), Metropolitan District (Met Dist), London Borough (LB) or District National Park boundary	



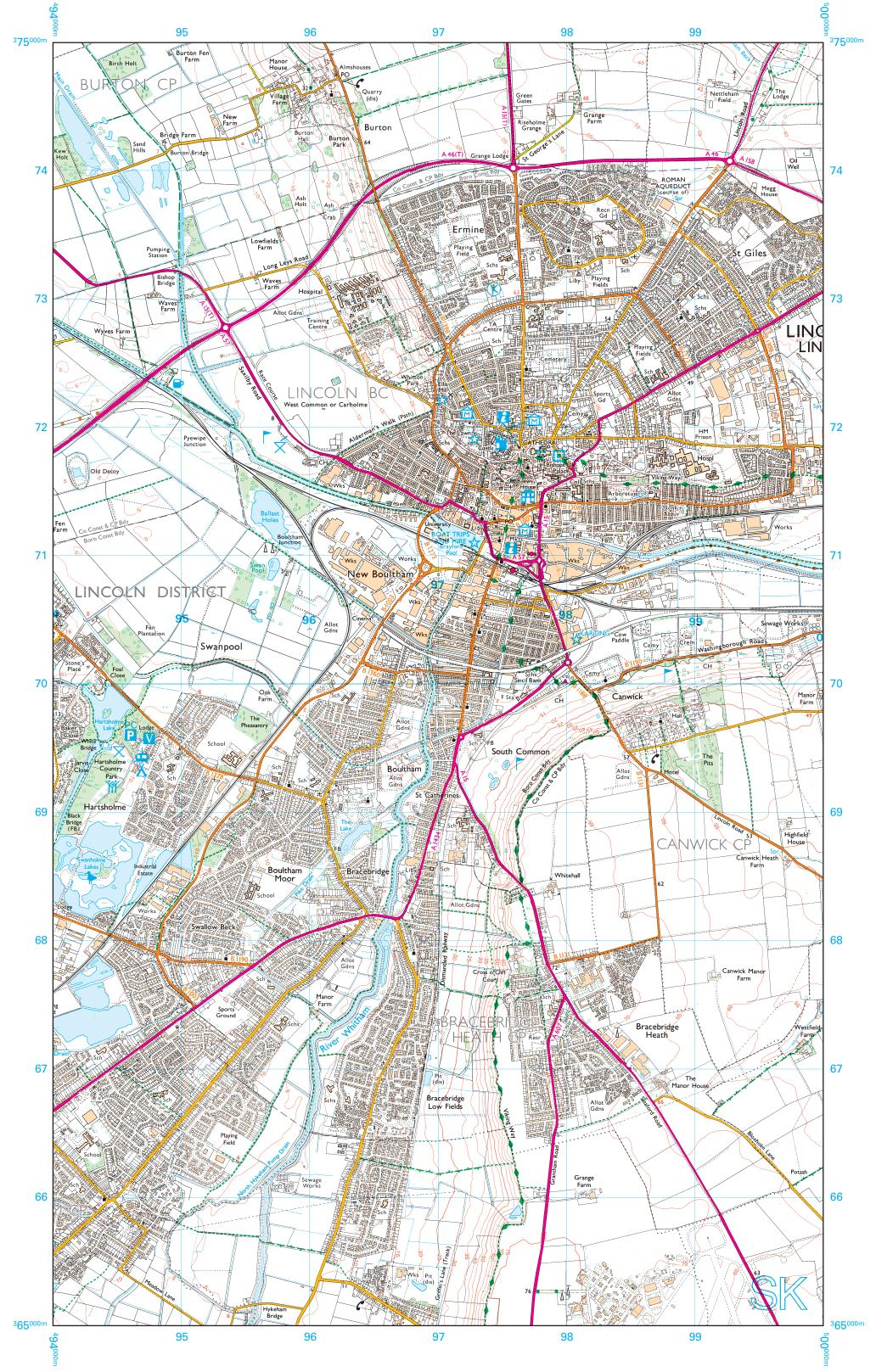


Extract produced by Ordnance Survey 2003

© Crown copyright 2000

Ordnance Survey and the OS Symbol are registered trademarks and Explorer is a trademark of Ordnance Survey, the national mapping agency of Great Britain. Reproduction in whole or in part by any means is prohibited without the prior written permission of Ordnance Survey. For educational use only.

1:25 000 Scale **Explorer Series**



Four colours should appear above; if not then please return to the invigilator.