

Hierdie vraestel bestaan uit 8 bladsye en 'n werkblad. This question paper consists of 8 pages and a work sheet.

### WCED: SENIOR CERTIFICATE EXAMINATION/N'2005 (1030.2) GEOGRAPHY SG/P2

# **GEOGRAPHY SG (SECOND PAPER) - MAPWORK**

The questions in this paper are based on the topographical map 3318DB & DD and 3319CA & CC PAARL of the 1:50 000 SA topographical series and the orthophoto map 3318DB 25 PAARL, which is a section of the mapped area.

# **INSTRUCTIONS**

- 1. Write your **examination number** in the space provided on the front page of this question paper.
- 2. All questions are **compulsory**.
- 3. Write all the answers on the question paper.
- 4. Use the **worksheet** (last page of question paper) for all your calculations.
- 5. Certain questions can only be answered if the **topographical map and the orthophoto map are studied together**.
- 6. The scales and key (reference) appear on the **REVERSE SIDE** of the topographical map.
- 7. The following is a selection of **Afrikaans** words which appear on the map, with their translations:

AFRIKAANS	ENGLISH
Kelder	Cellar
Kerk	Church
Paarlrots	Paarl Rock
Taal Monument	Language Monument

8. The topographical map and orthophoto map <u>MUST</u> be returned to the invigilator when you have answered the question paper. They become the property of the school.

TEN REASONS TO VISIT PAARL Wellington Second largest outcrop (exposure) of 1. PAARL granite in the Southern Hemisphere (Paarl Rock) Franschhoek 2. The only Language Monument in the world . Cape Town Clifton Kaapstad Stellenbosch 3. Highest church steeple in South Africa (NG Toringkerk) 4. Oldest church still in use in South Africa False Bay (Strooidakkerk) alsbaai 5. Oldest existing coopery in South Africa Hermanus (FS Smit & Co). A coopery makes vats for the storing of wine. 6. Largest wine cellar (under one roof) in South Africa (KWV) A mere 40 minute drive outside Cape 7. Longest main road in South Africa (11 km) Town, at the foot of Paarl Mountain 8. First step of Nelson Mandela's walk to lies Paarl, the third oldest settlement freedom from Victor Verster jail (now in South Africa. Paarl, with its 75 Drakenstein Prison) 000 inhabitants, is today the biggest 9. Third largest mosque in South Africa town in the Cape Winelands. (Masjidul, Lapperts Street) Only kosher wine estate in South Africa 10. (Zandwijk)

Study the information below which refers to the urban settlement, Paarl, and which will also provide useful information for answering some of the questions.

Source: Sunday Times

# **<u>QUESTION 1</u>**: MAP SKILLS

# Two well-known sports events in Paarl are the Paarl Boxing Day Sports and the Berg River canoe marathon.

1.1	The organizers of the Paarl Boxing Day Sports would like to organise a street mile along the length of Lady Grey Street between points A and B on the orthophoto map. Calculate the distance between A and		
	B in kilometres.	4x1	[4]

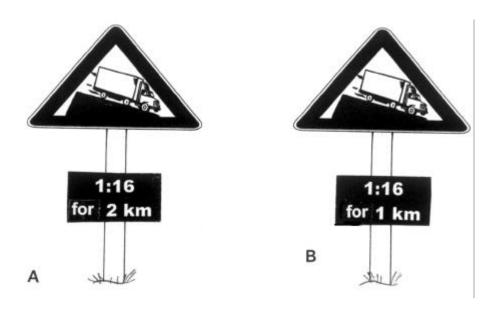
#### WCED: SENIOR CERTIFICATE EXAMINATION/N'2005 (1030.2) GEOGRAPHY SG/P2

1.2 Every year, the Berg River canoe marathon starts at the Kalkoentjiesdrift Bridge indicated at C on the orthophoto map. Canoeists then row downstream to finish at Velddrif.

In what direction does the Berg River flow? Give one reason from the topographical map and orthophoto map to support your answer. 2x2 [4]


.....

1.3 Drivers of heavily loaded trucks experience problems to controlling their vehicles between the points indicated D and E on the topographical map. The Traffic Department of Paarl would like to warn the drivers about the steep slope by erecting one of the following road signs:



Which one of the two signs should be erected? Mark the appropriate block with an X.

1x2 [2]



# **<u>QUESTION 2</u>**: THE WEMMERSHOEK DAM, PAARL'S WATER SUPPLY

The Wemmershoek Dam serves as the main water source for Paarl. The water in the dam is so clear that it can be purified very cheaply.

2.1	2.1 Give ONE indication from the topographical map that the dam is used for drinking water.			

2.2 The statistics below represent the total annual rainfall at the weather station close to the CBD in Paarl and of the weather station at the Wemmershoek Dam. The distance between the two weather stations is approximately 20 km.

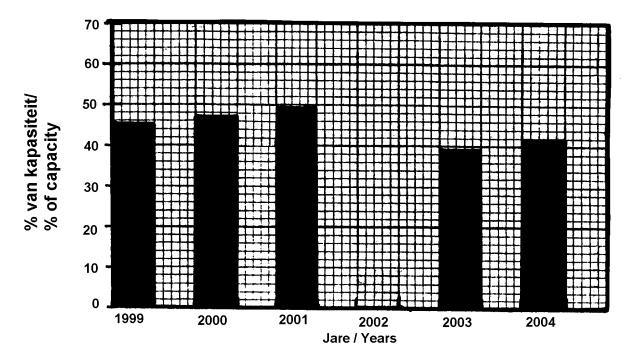
Close to CBD	525 mm
Wemmershoek Dam	1025 mm

2.2.1	Why can the location of the Wemmershoek Dam be regarded as ideal if the rainfall is taken into account?	1x2	(2)	
2.2.2	Why is there such a large difference in rainfall between the two weather stations?	1x2	(2)	
				[4]

(1030.2)

#### WCED: SENIOR CERTIFICATE EXAMINATION/N'2005 **GEOGRAPHY SG/P2**

2.3 The bar graph below represents the storage levels of the Wemmershoek Dam between 1999 and 2004. Answer the questions that follow.



				/ <u>14</u> /
2.3.3	Between which two years do we find the sharpest increase in storage levels of the dam?	2x2	(4)	[8]
2.3.2	In which year did the dam reach its lowest storage level?	1x2	(2)	
2.3.1	The storage level of the dam in 2002 was 57,7%. Complete the graph by drawing in the bar for 2002.	1x2	(2)	

#### **GEOMORPHOLOGY – THE PEARL OF SOUTH AFRICA QUESTION 3:**

# The town of Paarl was named after the massive granitic intrusion which appearss like a pearl when the sun's rays strike it at a certain angle.

3.1 Indigenous knowledge systems: Because of the shape of the structural landscape at F on the topographical map, Paarl Rock was called Skilpadberg (Tortoise mountain) by the Khoi (indigenous people of this area). With which type of structural landscape, massive igneous rock or inclined sedimentary strata, can Paarl Rock, indicated at F on the orthophoto map be associated? Give a reason for your answer. 2x2 [4] 6

	WCI	ED: SENIOR CERTIFICATE EXAMINATION/N'2005 GEOGRAPHY SG/P2	(1030.2)	
3.2	Is Paarl Rock an exp	posed batholith or a laccolith?	1x2	[2]
				/ <u>6</u> /
<u>QUE</u>	STION 4:	PAARL, A MECCA FOR TOURISTS		
		annually because of its historical significance and ed wines on the many wine routes of the region.	!	
page		listed in the "Ten reasons to visit Paarl" on attractions found at the point indicated G, H and I	3x2	[6]
G				
Н				
Ι				
				/ <u>6</u> /
<u>QUE</u>	<u>STION 5</u> :	PAARL IN THE CAPE WINELANDS		_
The f farm		erranean climate provide perfect conditions for		
and ir		n the topographical map, the orthophoto map en reasons to visit Paarl" that grape farming Paarl?	3x2	[6]
				/ <u>6</u> /

7

# WCED: SENIOR CERTIFICATE EXAMINATION/N'2005 (1030.2) GEOGRAPHY SG/P2

QUES	<u>TION 6</u> :	URBAN AREA OF PAARL		
6.1	J, K, L and M respecti	present the buildings in the zone of decay indicated at vely on the orthophoto map. Identify some of the bund in Paarl's zone of decay, as represented by any	3x2	[6]
	РНОТО 1			
	РНОТО 2			
	РНОТО 3			
	РНОТО 4			
6.2		ns that are found in the rural urban fringe of Paarl, 44'S and 33° 47'S on the topographical map.	3x2	[6]
6.3	Describe the factors what N on the topographic	nich favour the location of the industry indicated cal map.	3x2	[6]

/<u>18</u>/

# GRANDTOTAL: /<u>60</u>/