## JUNIOR LYCEUM ANNUAL EXAMINATIONS 2006

Educational Assessment Unit - Education Division

FORM 1	GEOGRAPHY	TIME: 1 h 30 min		
Name:	Class:	Class:		
<b>N.B.</b> Answer all questions. W	rite clearly. You may use an	extra paper for Question 8.		
1. Look at the MAP in Figure then answer the following que		_		
<ul> <li>a. The Community Centre is of</li> <li>b. Crocodile Works are to the Bingo Hall.</li> <li>c. The Government Offices at south-east) of Inkerma</li> <li>d. The (West, East, north-east)</li> <li>e. The Market Hall is in grid</li> <li>f. Crocodile Works are in grid</li> <li>g. Which building is peculiar</li> </ul>	e (north-east, north-west, source to the (north-west, north-ean House. st, South) part of town has a square (7088, 7190, 7189, 7184, 7188, 7089, 7188,	ath-east, south-west) of the (1) ast, south-west, (1) wooded park with trees. (1) 7389). (1) 7189). (1)		
What shape is it?		(2)		
h. What is the straight line dis	stance between the centre of I	Market Hall and the centre		
of Bingo Hall?		(1)		
i. The distance from Manton	House to Saw Mills along Ne	wbury Road, High Street,		
and Phillips Street	is	(2)		
j. The word "WORKS" show tourist resort, indu k. What sport do the girls pra	ıstrial).	(1) _ How do you know?		
1. One building in grid square	27290 tells us about a favouri	(2) te pastime of the people of		
Aston Newtown. V m. The houses in Burlington terraced houses with n. The Car Park in High Stree	Street are (fully detached ville one yard, terraced houses w	ith front and backyard) (1)		
problem solved?		(2)		
o. What evidence is there in g	grid square 7387 that a wood	or a forest is quite near?		
p. Judging by the pattern, sha Newtown must be (5 q. Aston Newtown is in the M	50, 100, 500, 1000) years of	old. (2)		
grid squares 7189 and	d 7190 proves this?	(2)		

Geography Form 1 Page 1 of 6

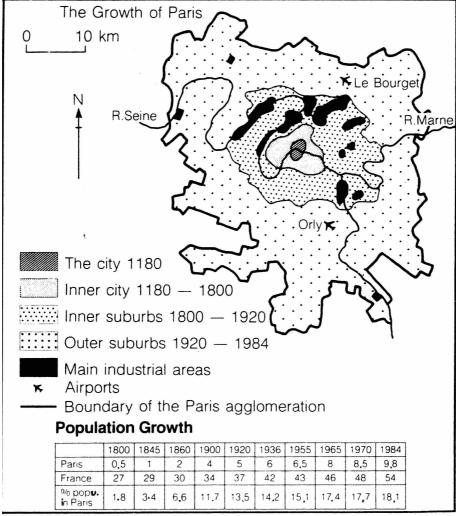
blan	ks with the words chosen to	from the follow	wing list	to complete the writ	e-up.
LIS	Γ: hangars, destinatio hotels, 1 April 1974,			-	companies,
Air	Malta is Malta's national		It	was formed by a	resolution of
Mal	ta's Parliament in 1973, bu	t started flying	g operatio	ons on	The
	of Air Ma	lta are to esta	ıblish, m	aintain, develop an	d operate air
trans	sport services to and from	n Malta by n	neans of	carriage of	,
	tht and mail in order to se				
					-
	at, and	_		_	_
are	large	_ in which	aeropla	nes are overhaule	d for good
maiı	ntenance.				
In 1	973 Air Malta had only	two Boeing	720 Bs,		(hired) from
Paki	stan International Airways	s. Today Air I	Malta ow	ns 4 Airbus A320s,	5 Airbus A
319,	and 5 Boeing 737-300.	The first		served by Ai	r Malta were
Lon	don, Birmingham, Manch	ester,		, Frankfurt, Paris,	and Tripoli.
	now ser				
	Eastern Mediterranean. A			-	
					_ III Iviana as
weii	as various subsidiary		_•	(12)	
3. a	. Here is a list of TEN	products. Nea	r each o	one of them write t	he means of
trans	sport normally used for it f	from either:	SEA;	AIR, or BOT	H (10)
	product	transport		product	transpor t
i	coal		vi	newspapers	
ii	cranes		vii	computer parts	
iii	cameras		viii	cement	
1V V	watches trucks		ix	freezers meat	
V	HUCKS		X.	meat	
	which year was the Europ			II : 0	(1)
c. How many countries are full members of the European Union? (1) d. In which year did Malta join the European Union? (1)					
	ention two countries that I				
				(2)	
f. W	hy cannot Brazil ever beco	ome a member	of the E	uropean Union?	(1)
					(1)

2. These notes include some of the latest information about AIR MALTA. Fill in the

Page 2 of 6 Geography Form 1

4. Here is Figure 2: MAP OF PARIS, which shows us how Paris, the capital city of France, grew over the years. Below is a table showing the population of Paris and France in millions of people during selected years. Study the map and table and answer the following questions or choose the right answer: (10)

Figure 2: <u>Map of Paris</u>



- a. The city of Paris was very small in (1800, 1920, 1180, 1500).
- b. There were (1, 2, 8, 9.8) million people in Paris in 1800.
- c. The population of France in 1984 was (43, 46, 48, 54) million people.
- d. The main industrial areas of Paris are in the (city, inner city, inner suburbs, outer suburbs).
- e. There are two international airports in Paris. They are both in the (city, outer suburbs, inner suburbs, inner city).
- f. Greater Paris, including the outer suburbs, is about (25, 50, 100, 200) kilometres across.
- g. The Central Business District (CBD) of Paris is in the (city, inner city, inner suburbs, outer suburbs).
- h. Give one reason why Paris never had any great problem for water.

In what year did the population of Paris reach 5 million?

i. In what year did the population of Paris reach 5 million?

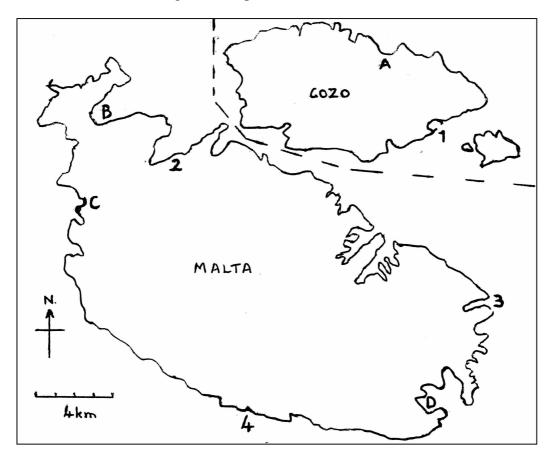
j. The largest part of Paris is the Outer Suburbs. It is mostly (industrial, residential, recreational, business) area.

Geography Form 1 Page 3 of 6

5. Here is figure 3: Map of the Maltese Islands, showing 4 sandy bays and 4 rocky bays that are very popular. Name them in the blank spaces near their proper number or letter:

(8)

Figure 3: <u>Map of the Maltese Islands</u>



	<u>Sandy Bays</u>		<u>Rocky Bays</u>
A		_ 1	
В		_ 2	
C		_ 3	
D		_ 4	

6. Here are twelve KEY WORDS you have learned in Geography. Write them near their proper meaning below: (12)

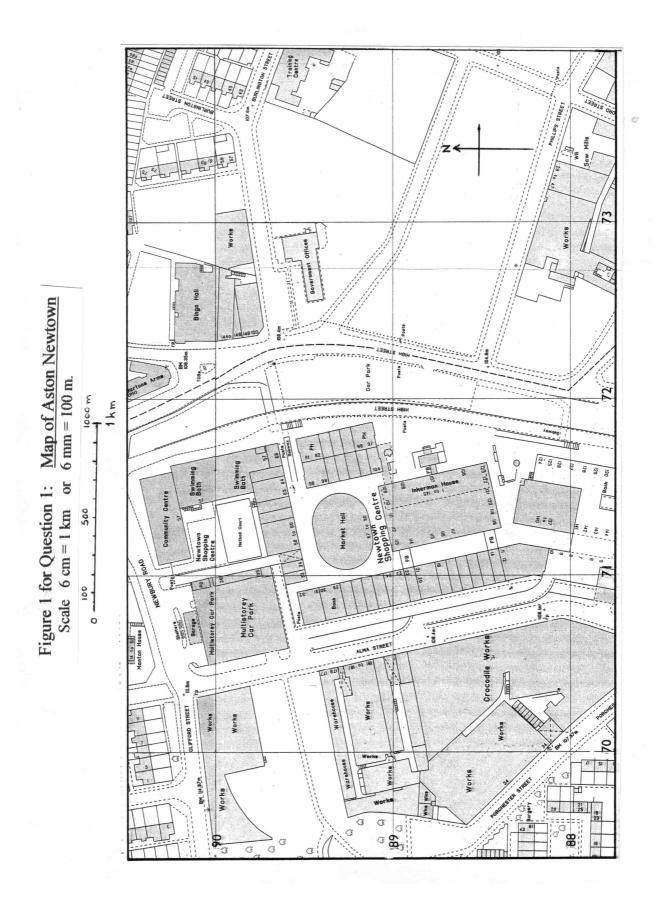
<u>KEY WORDS</u>: - archipelago, atlas, eastings, compass, origin, freight, convenience shops, residential areas, atmospheric pressure, fossil, cash crops, lampara

	key words	<u>meanings</u>
a		place where a journey or voyage starts.
b		imaginary vertical grid lines on Ordnance Survey Maps.
c		cargo or goods transported from one place to another.
d		vegetables and fruit that earn a lot of money when sold.

Page 4 of 6 Geography Form 1

remains of old dead things that have turned to rock.					
f a group of nearby islands.					
g a fishing method where light is used to attract fish.					
h the weight of the air as measured by a barometer.					
i place where people have their homes.					
j a book of maps.					
k place where we can buy things of daily use.					
1 the instrument that shows us the directions.					
7. Write TRUE or FALSE near each of the following ten statements: (10)					
b. Geologists call the ancient Mediterranean Sea, Tethys Sea					

Geography Form 1 Page 5 of 6



Page 6 of 6 Geography Form 1