

# Coimisiún na Scrúduithe Stáit State Examinations Commission

# **LEAVING CERTIFICATE EXAMINATION, 2005**

# **GEOGRAPHY - ORDINARY LEVEL**

### MONDAY, 13 JUNE - AFTERNOON, 1.30 to 4.50

# **INSTRUCTIONS TO CANDIDATES**

Question 1 concerns the Ordnance Survey map and is compulsory.

The other questions, from 2 to 18, are laid out in **FOUR** sections. These are Physical Geography, Social Geography, Economic Geography, Regional and World Geography.

**Five questions** must be answered, but **not more than two questions** may be answered from any one section. Candidates must attempt:

- Question 1;
- One Regional and World Geography question [from Questions 14 18];
- Three other questions from 2 18;

The choice of questions from 2 to 18 is subject to the restriction, specified above, that **not more than two questions** may be answered from any one section.

**M.23** 

#### PLEASE MAKE SURE YOU HAVE AN ORDNANCE SURVEY MAP AND AN AERIAL PHOTOGRAPH BEFORE ATTEMPTING THIS PAPER.

## THIS QUESTION MUST BE ANSWERED

#### **<u>OUESTION 1.</u> ORDNANCE SURVEY**

Examine the 1:50000 Ordnance Survey extract and legend supplied with this paper.

- (i) Draw a sketch-map of the area covered by the Ordnance Survey extract. On the sketch-map **mark** and **name** the following:
  - Lough Owel

- A railway line
- The Royal CanalA Motte
- A Nature Reserve
- Lady's Island

[**N.B.** The sketch-map should **not** be a tracing and should be **smaller** than the original map]

(30 marks)

- (ii) Name and give locations for <u>FOUR</u> different types of antiquities to be found in this region. (20 marks)
- (iii) Using evidence from the Ordnance Survey extract only, suggest and explain **THREE** reasons why the town of Mullingar grew up at this location.

(30 marks)



Questions 2 – 5

#### **QUESTION 2. GLACIATION**



(i) Esker, Corrie (Cirque), Glaciated Valley, Pyramidal Peak, and Drumlin.

Name <u>TWO</u> of these features formed in **highlands and** <u>TWO</u> features formed on **lowlands**. (20 marks)

(ii) Explain, with the aid of a diagram, how any <u>**THREE</u>** of the features selected in part (i) were formed. Give an Irish example for each.</u>

(60 marks)

#### **QUESTION 3.** THE SEA (MARINE)

(i) Name <u>TWO</u> features formed along highland coasts and <u>TWO</u> features formed along lowland coasts.

(20 marks)

(ii) Explain, with the aid of a diagram, how any <u>THREE</u> of the features **named in part (i)** were formed. Give an **Irish example** for each.

(60 marks)

#### **<u>QUESTION 4.</u> <u>EARTH MOVEMENTS</u>**

- (i) Earthquakes, Fold Mountains and Volcanoes.
  Select any <u>TWO</u> of the above and for each one you select:
  - Name <u>ONE</u> area in the world where it occurs.
  - Describe and explain how it is caused, with the aid of a diagram.
- (ii) Describe and explain <u>TWO</u> possible effects of an earthquake on a major city.

(20 marks)

#### **<u>QUESTION 5.</u>** THE PHYSICAL WORLD

Explain **<u>TWO</u>** of the following statements in some detail:

(i)	Erosion by rivers has resulted in many distinctive landforms in Ireland.	(40 marks)
(ii)	Weathering can be caused by physical <u><b>OR</b></u> chemical processes.	(40 marks)
(iii)	Weather forecasting is becoming more accurate each year.	(40 marks)
(iv)	Irish bogs are under threat and should be preserved.	(40 marks)

# **SOCIAL GEOGRAPHY**

#### Questions 6 - 9


#### **<u>QUESTION 6.</u> <u>AERIAL PHOTOGRAPH OF MULLINGAR</u>**

Examine the aerial photograph supplied with this paper.

(i) Draw a sketch-map of the area of Mullingar covered by the aerial photograph. On it mark and name the following: [**N.B.** This should **not** be a tracing and should be **smaller** than the photograph]. Two connecting streets An area of woodland • Two churches A car park • • A housing estate • (30 marks) (ii) Imagine that a developer wishes to build a new leisure complex in the area of Mullingar covered by the photograph. Give a location suitable for the development and explain **THREE** reasons for your choice. (30 marks) (iii) Using **both** the aerial photograph **and** the Ordnance Survey extract, describe briefly **TWO** pieces of evidence that Mullingar is a major market town.

(20 marks)

#### **POPULATION STUDIES**



- (i) There are many factors that influence population growth. Among these are:
  - Health
  - War
  - The status of women
  - Education
  - Improved technology
  - Unemployment

Select any <u>THREE</u> of the above factors and explain how each affects population growth.

(60 marks)

(ii) "Family size has been falling in the **Developed World** and this will lead to problems in the future." Do you agree with this statement? Explain your answer.

(20 marks)

#### **QUESTION 7.**

#### QUESTION 8. URBAN STUDIES

- (i) Rapid Population Growth has created many **problems in cities**. Among these are:
  - Lack of Housing
  - Traffic Congestion
  - Pollution
  - Crime and Drugs
  - Disease

Select any <u>**THREE</u>** of these problems and explain **each** by referring to a **city** <u>**OR**</u> **cities** you have studied.</u>

(60 marks)

(ii) "Rural Depopulation occurs when many people move out of rural areas."

Explain <u>ANY TWO</u> effects this depopulation can have on any <u>ONE</u> region studied by you.

(20 marks)

#### **<u>QUESTION 9.</u>** SOCIAL GEOGRAPHY ISSUES

Examine **<u>TWO</u>** of the following statements in some detail:

(i)	Urban Sprawl is a problem in modern cities.	(40 marks)
(ii)	Much of the work done by women is unpaid and therefore under-valued in both the developed world.	eloping and (40 marks)
(iii)	Discrimination is often suffered by migrants.	(40 marks)
(iv)	Birth Rates and Death Rates influence population change.	(40 marks)

# **ECONOMIC GEOGRAPHY**

Questions 10 - 13

#### **QUESTION 10. ENERGY**



- (i) Name and explain in detail <u>THREE</u> forms of renewable energy. (60 marks)
- (ii) Explain <u>TWO</u> ways in which people could conserve energy in the home. (20 marks)

#### **<u>QUESTION 11.</u>** <u>AGRICULTURE</u>

- (i) There are many important factors that influence agriculture. Among these are:
  - Climate
  - Soil Fertility
  - Government Policies
  - Proximity (nearness) to Markets

Select any <u>TWO</u> of the above factors and explain in detail how **each** has influenced agriculture **in any area studied by you.** 

(40 marks)

- (ii) "The number of people working on the land is falling rapidly in the Developed World."
  - Explain in detail <u>TWO</u> of the causes of this decline **in any agricultural area studied by you.**
  - Explain <u>TWO</u> methods (ways) this decline might be slowed.

(40 marks)

#### **<u>QUESTION 12.</u> <u>ECONOMIC GEOGRAPHY ISSUES</u>**

Explain **<u>TWO</u>** of the following statements in some detail:

(i)	Rising oil prices are a growing concern in the world today.	(40 marks)
(ii)	There is growing concern at the loss of the Tropical Rain Forests.	(40 marks)
(iii)	The LUAS rapid rail system has been very successful in Dublin.	(40 marks)
(iv)	Manufacturing Industry is a system with inputs, processes and outputs.	(40 marks)

#### **QUESTION 13. FIELDWORK**

With reference to <u>ANY</u> fieldwork exercise that you have completed in Geography:

(i)	State the <b>title</b> and <b>aims</b> of the exercise.	(8 marks)
(ii)	Describe in detail <u>TWO</u> ways you prepared for the exercise.	(16 marks)
(iii)	Describe in detail <u>THREE</u> methods you used to gather the information.	(24 marks)
(iv)	Explain <b>THREE</b> results of the fieldwork.	(12 marks)
(v)	Explain in detail <u>THREE</u> methods you used to present your results.	(12 marks)
(vi)	Explain one change you would make if you were repeating the fieldwork exercise.	(8 marks)

### **REGIONAL AND WORLD GEOGRAPHY**

#### Questions 14 – 18

# • You <u>must</u> attempt at least One Question from Regional and World Geography, <u>but</u> you may not attempt more than Two Questions

#### **QUESTION 14. COUNTRIES AND THEIR REGIONS**

Ireland, Norway, Switzerland, Portugal, Spain and France In the case of <u>ANY ONE</u> of the above countries you have studied:

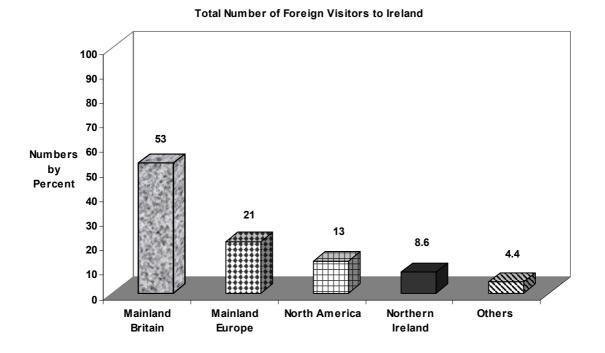
(i) Draw a sketch map to show how you would divide the whole country into <u>TWO OR MORE</u> <u>REGIONS</u>.

#### (20 marks)

- (ii) Select <u>TWO</u> of these regions and, in the case of **each**, describe the development of the region using the following headings:
  - Physical Geography
  - Agriculture
  - Manufacturing or Services

(60 marks)

#### **QUESTION 15. TOURISM**



(i) Examine the data in the chart above on the Number of Foreign Visitors to Ireland and answer the following:

•	Where do	most visitors	to Ireland	come from?

• What percentage comes from North America?

(10 marks)

(ii) Describe and explain in detail <u>**THREE</u>** reasons why tourists visit Ireland each year.</u>

(60 marks)

(iii) Explain <u>ONE</u> problem caused by large numbers of tourists visiting an area.

(10 marks)

#### **<u>QUESTION 16.</u> <u>REGIONS IN EUROPE</u>**

Scania, North Italian Plain, West of Ireland, The Nord/Pas de Calais, The Ruhr, The Sambre-Meuse.

- (i) From the list of regions above select and identify:
  - **ONE** Core Region
  - <u>ONE</u> Peripheral Region or <u>ONE</u> Resource Declining Region
- (ii) Describe the regions under the following headings:
  - Primary Activities
  - Secondary Activities

(60 marks)

(20 marks)

#### **<u>QUESTION 17.</u>** STATEMENTS ON EUROPE

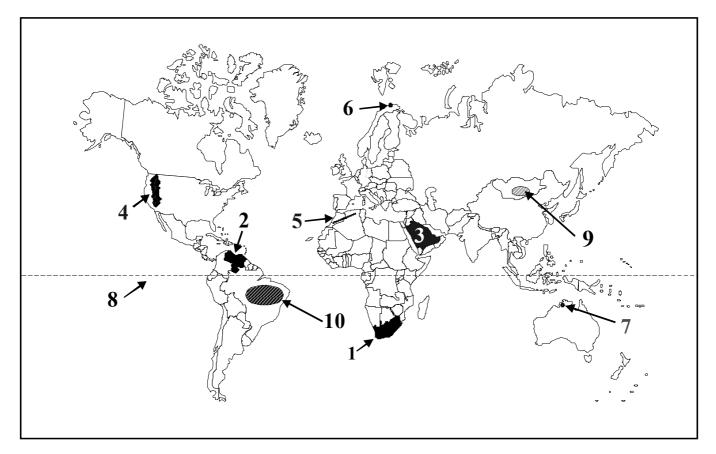
Select any **<u>TWO</u>** of the following statements and discuss them in detail:

(i)	Tourism plays an important part in the economy of Spain.	(40 marks)
(ii)	Much of Norway's wealth is based on its natural resources.	(40 marks)
(iii)	E. U. enlargement is bringing both problems and benefits for Ireland.	(40 marks)

(iv) Agriculture is the most important single industry in the economy of the Republic of Ireland.

(40 marks)

#### **QUESTION 18.** WORLD GEOGRAPHY



Examine the map of the world above.

#### (i) Name the items numbered 1 - 10 in your answerbook.

Countries 1, 2 and 3; Mountain Ranges 4 and 5; Cities 6 and 7; a Line of Latitude 8: a Desert Area 9 and a Forest Area 10. (20 marks)

(ii) The following areas have made world headlines in recent years.

\*The Sudan

\*Iraq

\*Middle East

Select <u>ONE</u> of the above areas and describe the issues involved.

(40 marks)

(iii)



"Fair Trade is the reason that the small farmers in our association have a livelihood at all. "

Jorge Ramirez, President, El Guabo Group, Ecuador

Explain <u>**TWO</u>** ways in which people in the Developed World can help to balance trade with the Developing World. (20 marks)</u>

# Blank Page

# Blank Page

# Blank Page