WARNING

You must return this paper with your answerbook, otherwise marks will be lost.

Write your Examination Number here

AN ROINN OIDEACHAIS AGUS EOLAÍOCHTA

JUNIOR CERTIFICATE EXAMINATION, 2001

GEOGRAPHY – ORDINARY LEVEL

SECTION 1 - FOLDER

MONDAY, 11 JUNE - AFTERNOON, 1.30 to 3.30

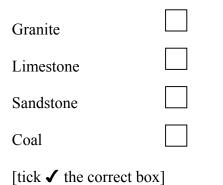
N.B. SECTION 2 OF THIS PAPER IS SUPPLIED SEPARATELY.

SECTION 1 (60 MARKS)

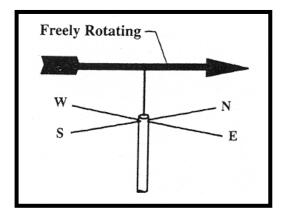
ALL questions to be answered. You have an either/or choice WITHIN 4 questions. Be sure to return this folder with your answerbook. Otherwise, marks will be lost.

1. <u>Rocks</u>

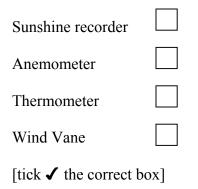
An example of an igneous rock in this list is:



2. <u>Measuring the Weather</u>



The instrument shown in the diagram above is a:



3. <u>Ocean Currents</u>

Choose the cold ocean current from this list of currents which flow in the North Atlantic:

Gulf Stream	
North Equatorial	
Labrador	
North Atlantic Drift	
[tick ✓ the correct box]	

4. Answer EITHER 4a OR 4b

4a. <u>Soil</u>

Leaching in soil means: Evaporating upwards of minerals Washing down of minerals by water The adding of minerals to the soil Bacteria breaking down dead vegetation [tick ✓ the correct box]

OR

4b. Natural Vegetation

 Trees like the one in the diagram are found in:

 Equatorial forests

 Savanna lands

 Temperate Deciduous forests


 Northern (Boreal) coniferous forests

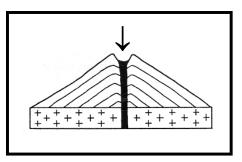
 [tick ✓ the correct box]



5. <u>Volcano</u>

The **hollow** in the top of a volcano as shown in the diagram is called a:





6. <u>Water</u>

 Irrigation means:

 Bringing water to dry land

 Draining water from wet land

 Protecting coastlines

 Using rivers for transport

 [tick ✓ the correct box]

7. <u>Air Pollution</u>

Acid rain is mainly caused by: Rain water mixing with oxygen

Farmers using fertiliser

Growing too many trees

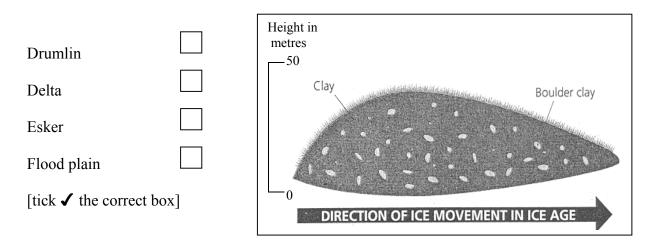
Burning fossil fuels

[tick 🗸	the correct	box]	
---------	-------------	------	--

8. Answer EITHER 8a OR 8b

8a. Glacial deposition

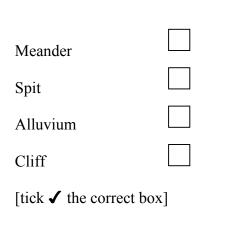
The feature in the diagram, formed by Glacial deposition is a:

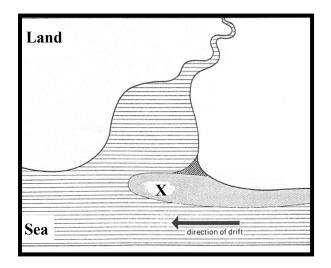


OR

8b. Coastal deposition

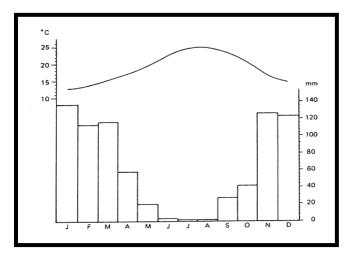
The feature marked 'X' in the diagram, formed by coastal deposition is a:





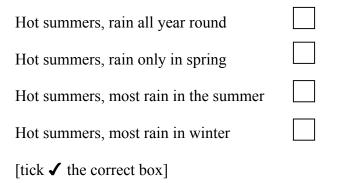
9. Answer EITHER 9a OR 9b

Look at the Temperature and Rainfall graph



9a. <u>Statistics</u>

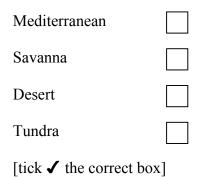
Which one of the following describes the climate of the place shown on the graph:



OR

9b. Type of climate

The type of climate shown by the above graph is:



10. <u>Economic activities</u>

One of these is a **Tertiary (Service)** economic activity:

Mining		
Fishing		
Teaching		
Making computers		
[tick \checkmark the correct box]		

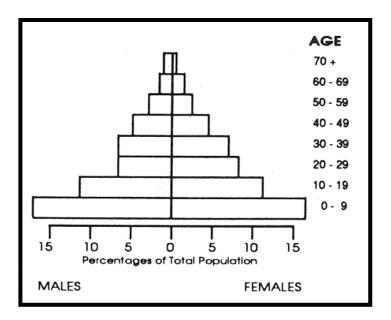
11. <u>Photograph</u> Study the photograph provided.

The use of farmland in the background of the aerial photograph is best described as:

Arable farming only	
Mixed farming	
Pastoral farming only	
Forestry	
[tick \checkmark the correct box]	

12. <u>Population</u>

Look at the age-sex pyramid:



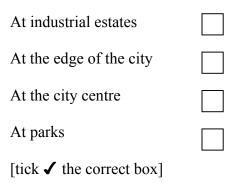
This pyramid shows the population of a

DEVELOPED COUNTRY or DEVELOPING COUNTRY

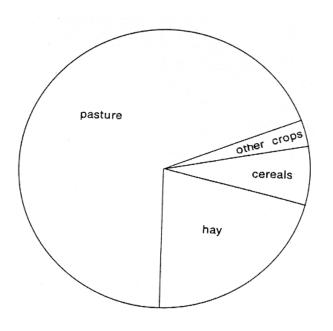
[circle the correct answer]

13. <u>City land values</u>

In large cities like Dublin, London and New York land is more expensive:



14. <u>Pie Chart</u>



Look at the pie chart of the use of farmland in Ireland: 20% (one fifth) of the land is used for:

Pasture	
Hay	
Cereals	
Other crops	

[tick \checkmark the correct box]



Look at the cartoon. Which of these statements is fully correct, **according to the advertisements in the shop window**?

Malaysian tea and cotton from India	
Nigerian tin and Chilean copper	
Jamaican bananas and Indian cotton	
Chilean coffee and Jamaican bauxite	
[tick ✓ the correct box]	

16. <u>Trade and Aid</u>

Look again at the cartoon above.

The message of this cartoon is:

Europe does not import food.

We import tin from Kenya

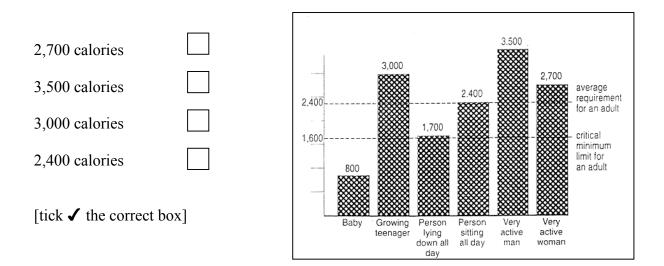
Countries depend on each other

Aid should only be for emergencies

[tick \checkmark the correct box]

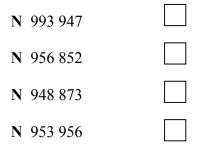
17. Food amounts

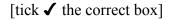
Examine the graph which shows the number of calories needed each day by different people. The **average requirement for an adult** is:



18. <u>Ordnance Survey</u>

Study the Ordnance Survey map and legend (key) provided. There are **standing stones** at grid reference:





19. Ordnance Survey

At N 956 852 the spot height is:

85 metres	
95 metres	
170 metres	
184 metres	

[tick \checkmark the correct box]

20. Answer EITHER 20a OR 20b

20a. Ordnance Survey

Bogtown at N 97 94 is likely to be so called because:

It is high up and has blanket bog	
It is flat, low lying and likely to be marshy	
There is a peat burning power station shown	
A large built up area is shown	

[tick \checkmark the correct box]

OR

20b. Ordnance Survey

The R171 road from Ardee (N 96 91) heads mainly:

North	
North-east	
North-west	
South	
[tick \checkmark the correct b	ox]

JUNIOR CERTIFICATE EXAMINATION, 2001

GEOGRAPHY – ORDINARY LEVEL

SECTION 2

MONDAY, 11 JUNE - AFTERNOON, 1.30 TO 3.30

SECTION 1 of this paper is in a separate folder, where spaces are provided for your answers.

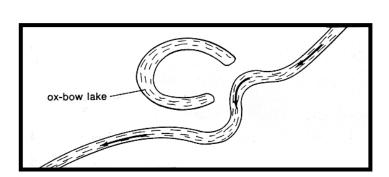
N.B. PLEASE REMEMBER TO RETURN YOUR FOLDER WITH YOUR ANSWER-BOOK.

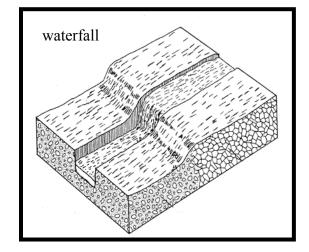
SECTION 2 (90 MARKS)

Answer **THREE** questions.

All questions carry equal marks.

1. <u>RIVERS</u>





- A. Using one of the diagrams above, explain how waterfalls OR ox-bow lakes are formed. [6]
- **B.** (i) Name and describe **TWO** ways rivers are used by people.
 - (ii) Name and describe **ONE** way rivers cause problems for people. [12]
- C. Look at the Ordnance Survey map and legend (key) provided.

Draw a sketch map of the area shown on the map.

Mark on and identify

- the River Dee a named tributary of the River Dee
- the town of Ardee a castle near the river
- a main road in Ardee which crosses the River Dee [12]

(Make sure to include a frame, title or heading and direction arrow on your sketch map.)

2. <u>A GEOGRAPHICAL MIX</u>

Answer <u>ANY</u> THREE of the questions: A, B, C, D.

A. TOURISM

'Climate attracts Irish people to tourist areas in many European countries for their holidays.'

- (i) Name **ONE** such tourist area you have studied.
- (ii) Explain why the climate attracts tourists.
- (iii) Give **ONE** <u>other</u> reason why the area you have chosen is important for tourism.

[10]

B. TRAFFIC CONGESTION

- (i) Give **TWO** reasons why traffic congestion happens so often in our towns and cities.
- (ii) Briefly describe **TWO** methods which have been used to ease such congestion.

[10]

C. POPULATION DENSITY

Choose a European country you have studied (for example Ireland, Sweden, Italy).

- (i) Name the country you have chosen.
- (ii) Name **ONE** part of it that is heavily populated.
- (iii) Name **ONE** part of it that is lightly populated.
- (iv) Explain **TWO reasons** why the heavily populated area has more people than the lightly populated area.

[10]

D. THE DEVELOPING WORLD

Imagine you are on a visit to an African village with an aid agency such as GOAL.

Write a letter to a friend and in it briefly describe **FIVE** things that are different from home.

[10]

3. Read the newspaper heading and answer the questions below:

'OVER 50 KILLED AS LANDSLIDE HITS SHANTY TOWN IN INDIA'

- A. What is a landslide? Explain how it happens. [8]
- **B.** (i) Describe **TWO** ways in which shanty towns are different from other towns.
 - (ii) Explain briefly why so many people would be killed by a landslide in a shanty town. [12]
- C. The population of a shanty town is high because people migrate (move) to it from the countryside.Explain why such people leave the country areas and why they are attracted to towns. [10]

4. <u>AERIAL PHOTOGRAPH</u>

Study the photograph of Ardee.

A. Draw a sketch map of the whole area shown on the photograph. Mark on and identify

• two connecting roads	• a Church	• a row of houses
• a group of trees	• a castle	[12]

- **B.** Imagine it is suggested to build a new shopping centre at the site of the timber yard in the centre foreground of the photograph.
 - (i) Explain **ONE** reason why some people might be in favour of **this** site.
 - (ii) Explain **ONE** reason why some people might be against **this** site.

[10]

- C. (i) At what time of year was this picture taken?
 - (ii) Using evidence from the photograph, give **ONE** reason for your answer.

5. ORDNANCE SURVEY

Look at the Ordnance Survey map and legend (key) provided.

- A. Using the legend (key) supplied, from within the built up area of Ardee (N 96 90) list THREE services which are provided.
 [9]
- **B.** It has been decided to build a factory at **N** 958 917, near the junction of the N2 and R171 roads.

Using information from the map explain **TWO** reasons for this choice of site. [10]

C. Compared with other areas shown on the map, there are less houses around the River Dee between N 98 91 and O 01 91. Using information from the map explain **TWO** reasons why this area has a lower population.

[11]