WARNING

Answer all questions in the spaces provided on this paper.

Write your Examination Number here.



Coimisiún na Scrúduithe Stáit State Examinations Commission

JUNIOR CERTIFICATE EXAMINATION, 2005

ENVIRONMENTAL AND SOCIAL STUDIES

HIGHER LEVEL

MONDAY, 13 JUNE – AFTERNOON 1.30 – 3.30

Instructions for candidates:

Attempt ALL FIVE Questions inside

- Question 1 on pages 2, 3, 4 and 5
 Answer parts (A), (B) and (C)
- Question 2 *on pages 6, 7, 8, 9* and *10* Answer part (A) <u>or</u> (B)
- Question 3 on pages 11, 12 and 13 Answer part (A). Then answer part (B) or (C)
- Question 4 *on pages 14* and *15* Answer parts (A) <u>and</u> (B)
- Question 5 on pages 16 and 17
 Check first that you have the map and aerial photo. Answer all questions

For Examiner's Use only:

Question	MARK
1	
2	
3	
4	
5	
TOTAL	
GRADE	

QUESTION 1

24 marks

Answer ALL THREE parts - (A) and (B) and (C)

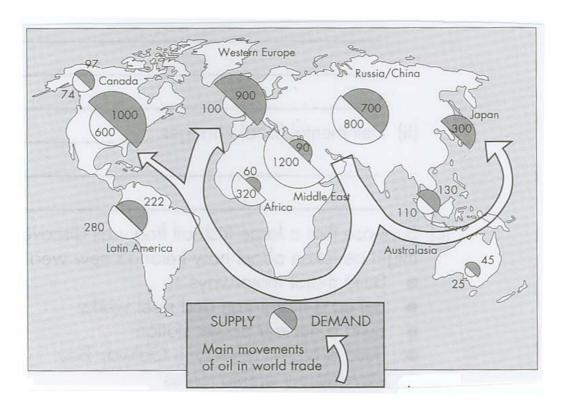
MULTIPLE CHOICE QUESTIONS **(A)** (12 marks) Answer 12 of the following questions, by putting a tick (\checkmark) in the correct box in each case. Example: A loom was used for: (a) weaving (b) writing (c) cleaning (d) cooking **(1)** 1. When did the first people arrive in Ireland? (a) 900 years ago (b) 9,000 years ago (c) 90,000 years ago (d) 900,000 years ago **(1)** What kind of burial site can be found at Newgrange? *2*. (a) portal dolmen (b) court cairn (c) passage grave (d) wedge tomb **(1)** *3*. Ireland's first bronze-smiths were called: (b) Bronze People (a) Beaker People (c) Pottery People (d) Copper People (1) 4. Which of the following is a secondary industry? (a) pharmaceuticals (b) plumbing (c) farming (d) mining (1) A barometer is used to measure: *5*. (a) rainfall (b) temperature (c) sunshine (d) air pressure (1) **6.** Ireland's prevailing wind is from the: (a) north-west (b) south-east (c) south-west (d) north-east **(1)**

<i>7</i> .	Name the Norman leader who conqu	iered most	of Ireland:		
	(a) James I		(b) Strongbow		
	(c) Henry VIII		(d) Silken Thomas		(1)
8.	During the Middle Ages, a castle had This was called a:	d an iron ga	ate which was lowered in times of attack	ck.	
	(a) portcullis		(b) barbican		
	(c) dungeon		(d) keep		(1)
9.	During the Middle Ages, the Black I	Death was a	a:		
	(a) tax		(b) punishment		
	(c) plague		(d) war		(1)
10.	Which of the following is a <i>developi</i>	ng country	:		
	(a) Portugal		(b) Peru		
	(c) Australia		(d) Canada		(1)
11.	Another name for the Greenhouse E	ffect is:			
	(a) Global Warming		(b) Acid Rain		
	(c) Ozone Layer		(d) Desertification		(1)
12.	The area shown on the Ordnance Sur	rvey Map i	s approximately:		
	(a) 100 sq. km.		(b) 500 sq. km.		
	(c) 1,000 sq. km.		(d) 1,500 sq. km.		(1)
13.	Which of the following countries joi	ned the Eur	ropean Union in 2004?		
	(a) Greece		(b) Spain		
	(c) Italy		(d) Poland		(1)
14.	Which Irish person served as United	Nations H	uman Rights Commissioner?		
	(a) Mary McAleese		(b) Mary Robinson		
	(c) Mary Harney	P	(d) Mary O'Rourke age 3 of 17	[Turn	(1) over

LIFE IN ANCIENT			(6 ma
Ancient Greece	Ancient Egypt	Ancient Rome	The Incas
Write a paragraph ab	out ONE of the following	topics in ONE of the civili	sations mentioned:
(a) Dwelling Place	ces		
(b) Arts and Craf	its		
(c) Pastimes			
(d) Burial Custor	ns		
Name of Civilisation			

(6)

Source AStudy the map below which shows world oil supply and demand in millions of tonnes.



Name TWO regions which supply more oil than they use.		
1	2	(2)
Name TWO regions w	hich use more oil than they produce.	
1	2	(2)
Describe briefly the ma	in movements of oil in world trade.	
		(2)

QUESTION 2 24 marks

Answer part (A) or (B)

(A) PLANTATIONS IN 17TH CENTURY IRELAND

(24 marks)

Source A

Study the map below and then answer the questions which follow.



1	2	
	WO counties that were not planted during the	
1	2	
Give TWO reasons wl	y the Ulster Plantation took place.	
1		
2		
2		
2Name the English King		
Name the English King There are a number of	g responsible for the Ulster Plantation. towns on this map. Name a town and state TV	
Name the English King There are a number of influenced its develops	g responsible for the Ulster Plantation. towns on this map. Name a town and state TV	
Name the English King There are a number of influenced its develope Name of Town:	g responsible for the Ulster Plantation. towns on this map. Name a town and state TV nent.	VO ways the Ulster Pl
Name the English King There are a number of influenced its develope Name of Town:	g responsible for the Ulster Plantation. towns on this map. Name a town and state TV nent.	VO ways the Ulster Pl

Source B

Study the extract below and then answer the questions which follow.

The following advice for a successful plantation was given by Francis Bacon:

"The people you plant ought to be gardeners, ploughmen, labourers, smiths, carpenters, joiners, fishermen, fowlers, some few apothecaries (chemists), surgeons, cooks and bakers. Above all, there ought to be brought store of biscuit, oatmeal, flour, meal, and the like, in the beginning, till bread may be had. For beasts or birds, take chiefly such as are least subject to diseases, and multiply fastest; goats, cocks, hens, turkeys, geese, house-doves, and the like."

Expla (a)	carpenter
(a)	car penter
(b)	baker
Why begin	does Bacon advise the planters to bring "biscuit, oatmeal, flour, meal and the like" in ning?
Give menti	ONE reason why Bacon advises the planters to bring the animals and birds that he has
	ONE reason why Bacon advises the planters to bring the animals and birds that he has
menti	ONE reason why Bacon advises the planters to bring the animals and birds that he has oned.
menti	ONE reason why Bacon advises the planters to bring the animals and birds that he has oned.
What	ONE reason why Bacon advises the planters to bring the animals and birds that he has oned.
What	ONE reason why Bacon advises the planters to bring the animals and birds that he has oned. is Bacon's impression of Ireland? State ONE point.

Page 7 of 17 [Turn over

(B) BRAZIL IN THE 20TH CENTURY

(24 marks)

Source A

Read the extract below and answer the questions which follow.

"The exploitation of natural resources generates revenue for the Brazilian government to pay for the country's massive foreign debt. To this end, vast areas of equatorial forest are being cut down. Valuable tropical woods such as Parana pine can be exported. Extra living space and farmland is created. There is access to the mineral deposits beneath the forests. There is space for the construction of a modern highway system. The highways permit the exploitation of mineral resources and help develop trade.

But a sensitive natural environment has been spoiled. Huge opencast mines scar the landscape. Valleys were flooded as hydroelectric (H.E.P.) power stations were built. H.E.P. supplies 90 per cent of Brazil's electricity.

Farmers from the drought-stricken North-East were attracted by grants of free land along the highways. However, the hot, wet and humid tropical climate makes for difficult working conditions. In addition, the tropical red earths or laterite soils soon become exhausted after the forest cover is removed. Many of the farmers surrendered their land to cattle ranchers and these migrants went to the cities in the South-East."

Write down TWO reasons why the equatorial forest is being cut down.	
1.	
2.	(2)
Write down TWO ways in which the environment has been destroyed.	
1.	
2.	
	(2)
Write down TWO difficulties the farmers faced.	
1.	
2.	
	(2)

	tric Power
Explain TV	VO difficulties farmers may encounter when they go to live in the cities.
1	
2	

Source B

Study the photograph below and then answer the questions which follow.



State	IWO points about the buildings as seen in the background of this photograph.
1.	
2.	
State	ONE aspect of Brazilian culture and tradition that may be seen from the above photogra
	g evidence from this photograph, state ONE way in which Brazilian culture can be by outsiders.

QUESTION 3

24 marks


Answer part (A). Then answer part (B) or (C)

(A) THE INDUSTRIAL REVOLUTION

(12 marks)

Source A

Study the picture below and then answer the questions which follow.



George Stephenson's locomotive, the Rocket

State TWO ways in	n which the <i>Rocket</i> was better than previous locomotives.	
1		
2		
	n which railways changed people's lives.	
•	i winen ranways changed people's rives.	
2		
State ONE way in	which railways helped industry.	

Page 11 of 17 [Turn over

(12 marks) **(B)** WORLD WAR I

Photograph AStudy the photograph below and then answer the questions which follow.



Soldiers in a trench during World War I

Name TWO items which a so	oldier used for protection. 2	
	Powers. Name ONE country on the Allied s.	
Allied Country	Central Powers' Country	
Write a paragraph on ONE of		
(a) The Causes of World Y(b) The U Boat Campaign		
(c) Gallipoli.		
(d) The Treaty of Versaill	es.	

(12 marks) **(C)** WORLD WAR II

Photograph BStudy the photograph below and then answer the questions which follow.



The Blitz in London

1	2	(2)
Using	the photograph, state TWO points to describe the damage caused during the Blitz.	
1		
2		
		(2)
Expla	in how the Blitz ended.	
		(2)
Write	a paragraph on ONE of the following:	
(a)	The Evacuation at Dunkirk. Pearl Harbour.	
(b) (c)	The Battle of Stalingrad.	
(d)	Concentration Camps.	
		(6)

24 marks

Answer BOTH parts – (A) and (B)

(A) AGRICULTURE IN THE DEVELOPED AND DEVELOPING WORLDS (12 marks)

Study Photograph A and Photograph B and answer the questions which follow.







Photograph B


	Photograph A shows a scene from the <i>developed</i> world. Name ONE country from the <i>developed</i> world where you would expect to see this scene.	ped
1	Name of Country	_(1)
]	Photograph B shows a scene from the <i>developing</i> world. Name ONE country from the <i>developing</i> where you would expect to see this scene.	ping
1	Name of Country	_(1)
	High crop yields are evident in Photograph A. Explain TWO reasons for this.	
	1.	
-	2	
_		_(4)
	Give TWO reasons why the farmer in Photograph B could not grow crops like the farmer in Photograph A.	
	1.	
-	2.	
		_(4)
	There are great inequalities between the <i>developed</i> world and the <i>developing</i> world. Give ONE way in which this inequality could be reduced.	_ ` `
_		
-		(2)

(B) WASTE DISPOSAL IN THE DEVELOPED AND DEVELOPING WORLDS (12 marks)

Study the Photograph A and Photograph B and answer the questions which follow.







Photograph B

Is Photograph B taken in the	developing world OR developed world?	
State TWO reasons why it is	s a good idea to separate waste materials as i	s shown in Photogr
1.		
2.		
	of waste materials besides metal that can be	
Name TWO different types	of waste materials besides metal that can be	separated into diffe
Name TWO different types containers.	of waste materials besides metal that can be	separated into diffe
Name TWO different types containers. 1 Explain TWO dangers cause	of waste materials besides metal that can be 2. ed by waste disposal in Photograph B.	separated into diffe
Name TWO different types containers. 1 Explain TWO dangers cause	of waste materials besides metal that can be 2	separated into diffe
Name TWO different types containers. 1 Explain TWO dangers cause	of waste materials besides metal that can be 2. ed by waste disposal in Photograph B.	separated into diffe

QUESTION 5

24 marks

Check that you have a map and a photograph before you answer these questions.

Examine the $1:50,\!000~\mathrm{O.S.}$ map and colour aerial photograph which accompany this paper and then answer the questions which follow.

The map shows the town of Drogheda and the area surrounding it.

Give th	e name of the railway bridge which crosses the river in Drogheda.
Laytow	on is located at the mouth of which river?
How m	any train stations may be seen on the map?
What is	s produced in the factory in grid square O 06 71?
Give O	NE piece of evidence from the map that people lived in this area in the past.
	evidence from the map, mention TWO sporting or leisure activities which a tourist vis a could enjoy.
	s a motorway on this map. Give ONE reason why you think it does not go through th f Drogheda.

The 1	photograph shows part of Drogheda town.	
8.	How many bridges over the river may be seen on the photograph?	(2)
9.	The industrial and commercial section of the town is found mainly beside the river.	(2)
	Why do you think that is?	
		(2)
10.	Describe the location of a residential area in the town.	
		(2)

Examine the colour aerial **PHOTOGRAPH** which accompanies this paper and then answer the questions which follow.

Blank Page

Blank Page

Blank Page