



GEOGRAPHY HIGHER LEVEL AND STANDARD LEVEL PAPER 2 – RESOURCES BOOKLET

Friday 6 May 2011 (morning)

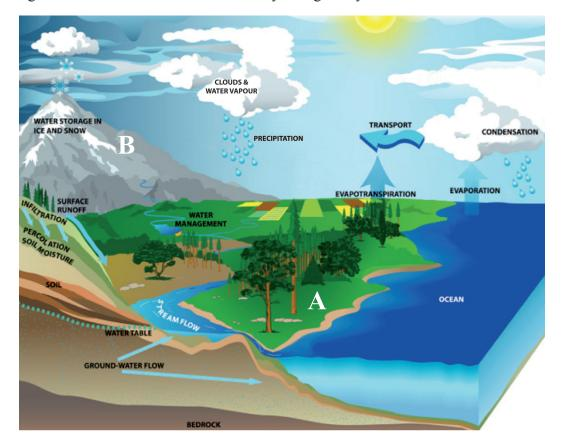
INSTRUCTIONS TO CANDIDATES

- Do not open this resources booklet until instructed to do so.
- Use the resources as appropriate to the questions in paper 2.

Blank page

Optional Theme A — Freshwater – issues and conflicts

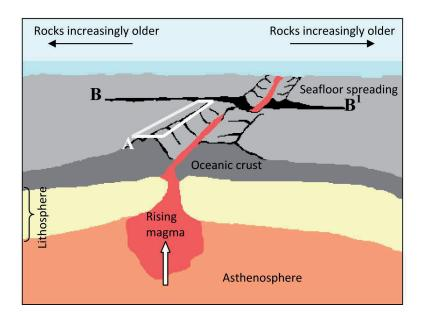
1. The diagram shows the main features of the hydrological cycle.



[Source: http://allritewaterconditioning.com/prosite/Whats_In_your_Water]


Optional Theme B — Oceans and their coastal margins

4. The diagram shows some of the main features of the ocean floor.



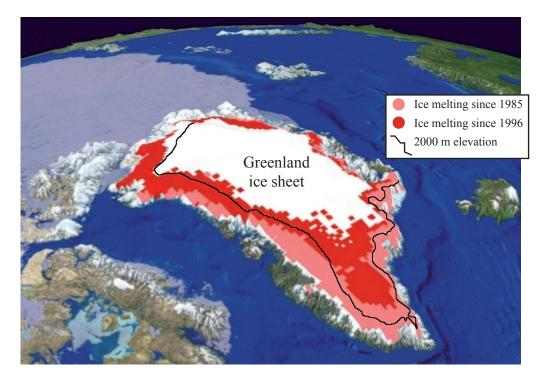
2211-5204 **Turn over**

5. The photograph shows a periglacial environment.



Reproduced with the permission of Natural Resources Canada 2011, courtesy of the Geological Survey of Canada (Photo 2001-120 by Lynda Dredge).

6. The image shows changes in the melting of the Greenland ice sheet.



©University of Colorado CIRES, courtesy Russel Huff and Konrad Steffen

Optional Theme D — Hazards and disasters – risk assessment and response

7. The map shows the distribution of volcanoes and areas at risk from earthquakes for part of the west coast of North America.

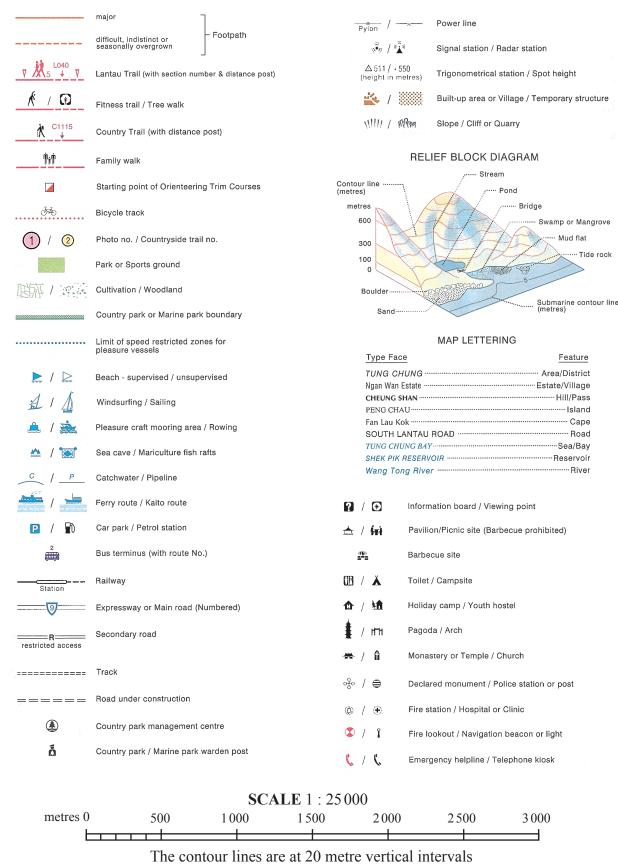
Map removed for copyright reasons

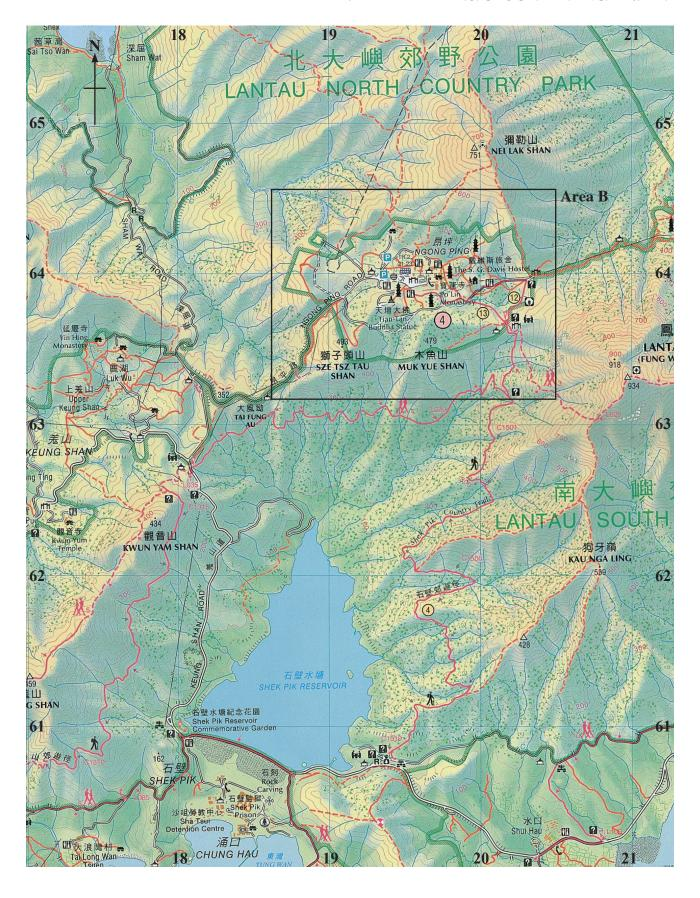
2211-5204 **Turn over**

Optional Theme E — Leisure, sport and tourism

9. The map extract shows the Lantau Country Park in Hong Kong.

Key/Legend for map:





[Source: Survey and Mapping Office, Lands Department, *Lantau Island and Neighbouring Islands*, Countryside Series, Edition 2 (2005). The map reproduced with permission of the Director of Lands. © The Government of Hong Kong SAR. Licence No. 35/2010]