N10/3/GEOGR/BP2/ENG/TZ0/XX/RE



## GEOGRAPHY **HIGHER LEVEL AND STANDARD LEVEL** PAPER 2 – RESOURCES BOOKLET

Wednesday 17 November 2010 (morning)

INSTRUCTIONS TO CANDIDATES

- Do not open this resources booklet until instructed to do so.
- Use the resources as appropriate to the questions in paper 2.



International Baccalaureate® Baccalauréat International **Bachillerato Internacional** 

## C11. Topographic mapping

# Key/Legend for map:

The map shows the area around Zeebrugge; a commercial port in Belgium. The scale of the map is 1:50000 and the contour interval is 2.5 metres. The map is dated 2002 and the satellite photograph is dated 2005.



E40 Road number – Exit Under construction Road less than 3.5 m wide Road with rough surface Dirt track - Path ----- Surfaced path Railway : H.S.T. – multi-track Railway : single track Railway : out of use -— – under construction Sidings – Station – Halt Level crossings Not electrified Bridges – Tunnel Bridge – Viaduct -Road narrowing - Tunnel Visible pipe – Aerial cableway Power transmission line Trigonometrical point ated – ground level -Built-up area Factory, warehouse, shed, garage Church – Chapel or ð t shrine – Cross – Castle Windmill – Watermill -Wind-engine Slope, crest – Dike or earth bank 必業 Rock – Spoil heap – Dunes Wall – Row of trees Deciduous trees – Conifers Mixed woodland Orchard, nursery, os – Park, lawn Sand - Heath or moor -

Sports complex

Saltings – Foreshore Salt meadows

KI.

Kler

ΡI

Pol.

Sch.

Nursing home

Integrated police force

Convent Mill Mol.

Pole

School Stgve Quarry

Vml. Former Zandgr. Sandpit

[Source: Satellite image of Zeebrugge, Institut Géographique National – Bruxelles – www.ign.be]

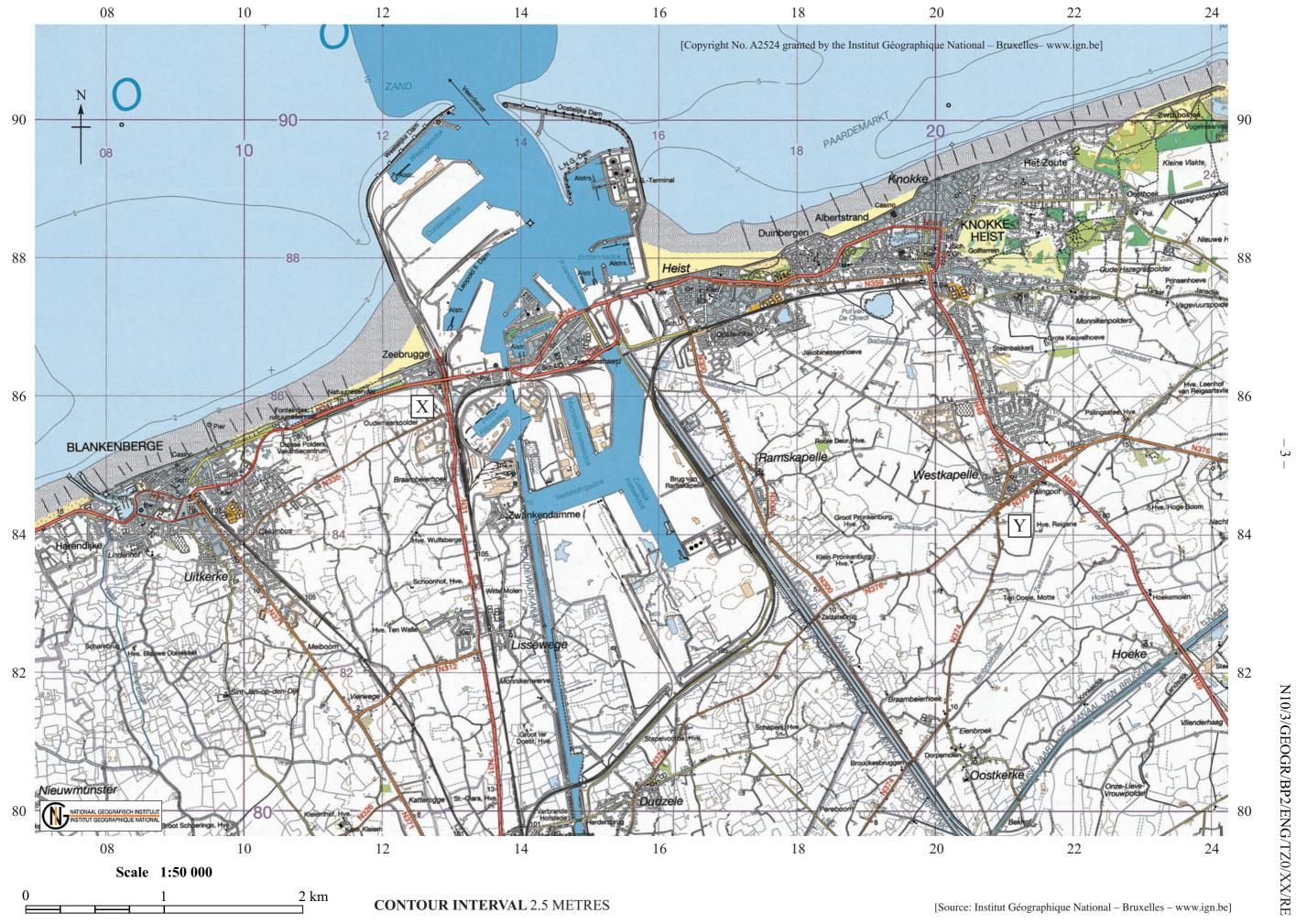
### Parking place : with/without filling station

Link

-----

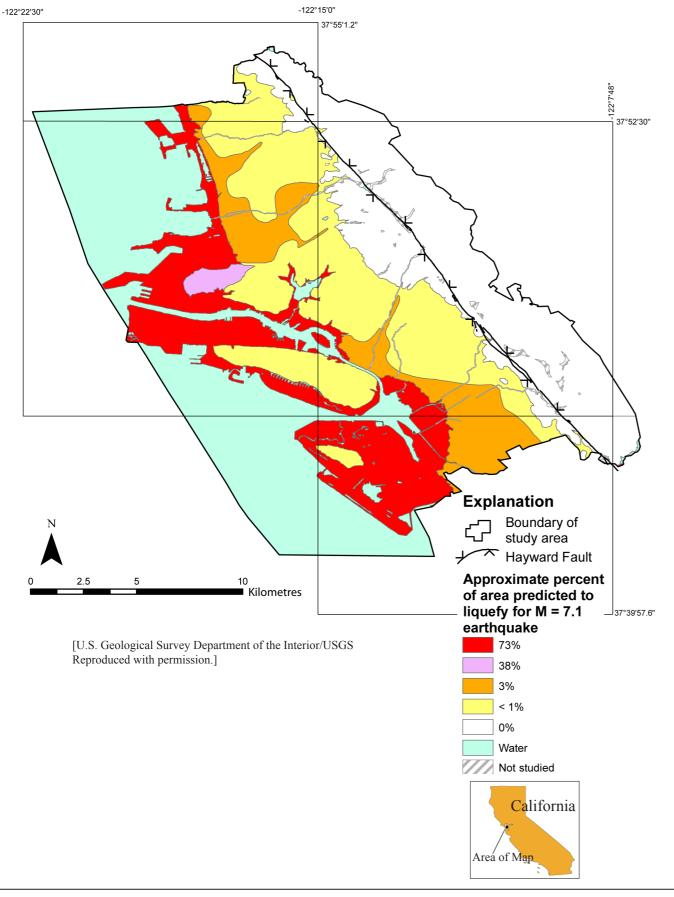
51	3	
king roads	Other roads	
	Dual carriageways	
	Roads with 4 or more lanes	
	Roads 7 m wide or more (2 or 3 lanes)	
	Roads 3.5 m to 7 m wide	
	a. Watercourse wider than 50 m	
b.	b. Watercourse 25 m to 50 m wide	
1.	c. Watercourse 15 m to 25 m wide	
	d. Watercourse 3 m to 15 m wide	
2.	e. Brook	
g.	f. Intermittent watercourse	
() (d.	g. Pond	
	h. Swamp, marsh	
	i. Spring, fountain, well, reservoir	
h	1. Navigable 2. Unnavigable	
·i. / f	f.	
e.	/	
/)))		
//	/	
1		
<u>ੱ ਝ</u> ਾਂ	Footbridge – Lock – Culvert – Dam	
$\rightarrow \rightarrow \rightarrow \rightarrow \rightarrow$		
000	Tower – Water-tower – Cooling-tower	
. <b>!</b>	Chimney stack – Conspicuous tree – Pylon (telecommunication)	I
	(letecontinunication)	2 -
o o o o	Stone – Kilometre stone	I
• • •	<ul> <li>Lighthouse – Signal-light – Beacon</li> </ul>	
¥ †		
	Cemetery – Ruin – Greenhouse	
(1)		
(2)	Contour Auxiliary contour	
(3) 100	Index contour	
• 11,3 78	8 Spot height – Height rounded to the metre	
Beek Broo Font. Four	ok ntain	
Pomp. Pum		
	ervoir ation bed	
Ab. Abbe		
	ey ding-stage	$\neg$
Beg. Beguinage Bw. Fire station		N10/3/GEOGI
	station vside cross	)/3
-	n hall	G
Hve Farn		ΈC
Kap. Chaj Kast. Cast	pel or shrine tle	Ğ
		Ŧ

# N10/3/GEOGR/BP2/ENG/TZ0/XX/RE



## (b) Structured question

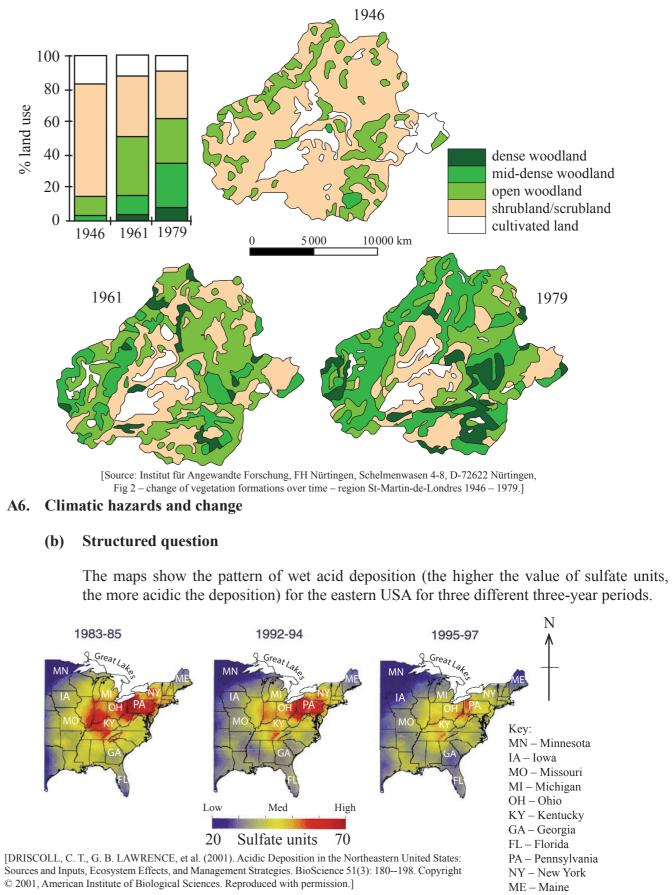
The map shows the liquefaction hazard in the communities of Alameda, Berkeley, Emeryville, Oakland, and Piedmont for a magnitude 7.1 earthquake on the Hayward fault (West Coast of the USA).

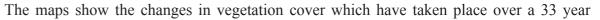


## A5. Ecosystems and human activity

## (b) Structured question

period in one area in Mediterranean France.





N10/3/GEOGR/BP2/ENG/TZ0/XX/RE