

IB DIPLOMA PROGRAMME PROGRAMME DU DIPLÔME DU BI PROGRAMA DEL DIPLOMA DEL BI

HIGHER LEVEL AND STANDARD LEVEL PAPER 2 – RESOURCES BOOKLET GEOGRAPHY

Friday 16 May 2003 (morning)

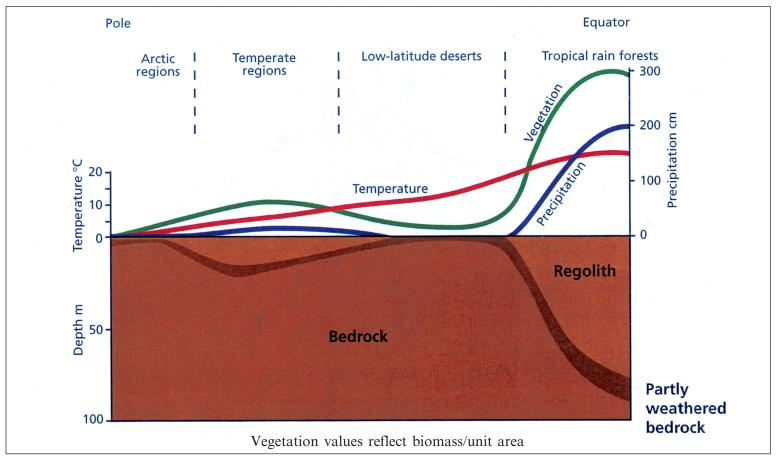
INSTRUCTIONS TO CANDIDATES

- Do not open this resources booklet until instructed to do so.
 Use the resources as appropriate to the questions in paper 2.

A4. Lithospheric processes and hazards

(b) Structured question

The diagram shows the depth of regolith at different latitudes and some of the factors influencing it.



- 2 -

[Source: I Cook et al., Geography in Focus (2000)]

C11. Topographic mapping

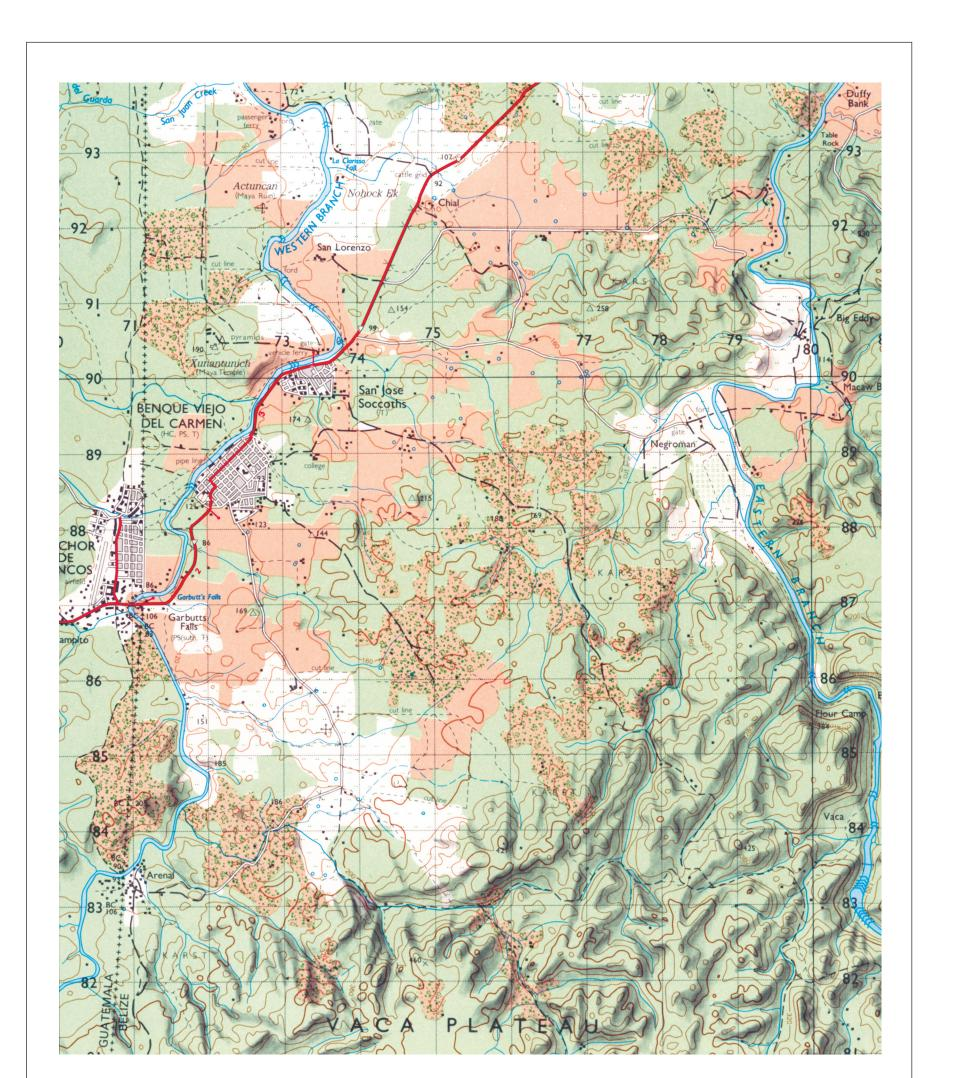
The map and photograph extracts show part of Belize.



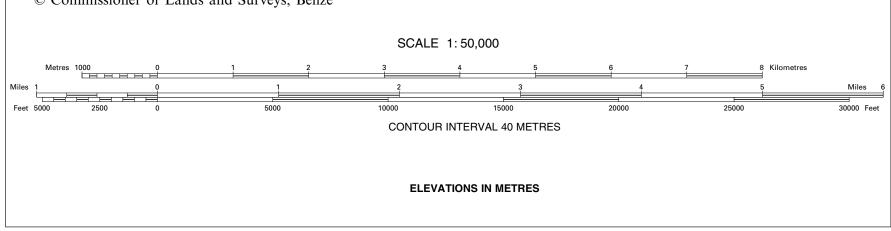
| LEGEND | |
|--|--|
| CULTURE | MISCELLANEOUS |
| Built-up area | International boundary +++++++++ |
| Village | District boundary +-+-+-+- |
| Buildings. Landmark building | Boundary cairn. Boundary pillar & BC 	ABP |
| Main route-sealed | Bridge. Culvert. Ford |
| Main route-unsealed, with distance | Causeway. Bridge liable to flood |
| in kms between markers | Ruin. Tank • oil Obstruction. Lighthouse ^mast _ |
| Secondary route-sealed | Cut line cut line |
| Secondary route-unsealed | Fence line × × × |
| Other route. Track | Landmark area |
| Route under construction = = = = = = = = = = = = = = = = | Danger area |
| Trail. Footpath | Nature reserve |
| DRAINAGE | RELIEF |
| Shoreline: definite, indefinite, man made | Contour-index200 |
| Watercourse with flow arrow | Contour-intermediate |
| Indefinite watercourse | Depression |
| Falls. Rapids. Dammed stream | Trig: major, minor △157 |
| Ditch, canal, drain | 473 |
| Lake. Reservoir. Dam | |
| Areas of numerous hollows and swamps " • • • • • • | Cliff (over 100m) |
| Water tank. Well/Waterhole. Spring • • • | Cliff or escarpment (less than 100m) |
| Reef. Rock. Rock awash 🎲 + * | Quarry or mine |
| Foreshore flats | Levee. Cave. Sink hole |

© Crown Copyright/MOD

| Filter beds etc. | fish farm | Sand, mud, gravel | Band |
|------------------------------|---|-------------------|------|
| VEGETATION | 9 | | |
| High jungle | \$ \$ \$ \$ \$ | | |
| Medium jungle | | | |
| Pine woods | * * * * * * * | | |
| Scrub | | | |
| Plantation | $\begin{array}{c} 0 & 0 & 0 & 0 & 0 & 0 & 0 & 0 & 0 & 0 $ | | |
| Pastureland | | | |
| Croplands: regular, temporal | 128 12 x 2 | | |
| Mangrove | KKem X Kax | | |
| Tidal grass swamp | ally ally ally | | |
| Swamp: grass, tree/bush | | | |



© Commissioner of Lands and Surveys, Belize

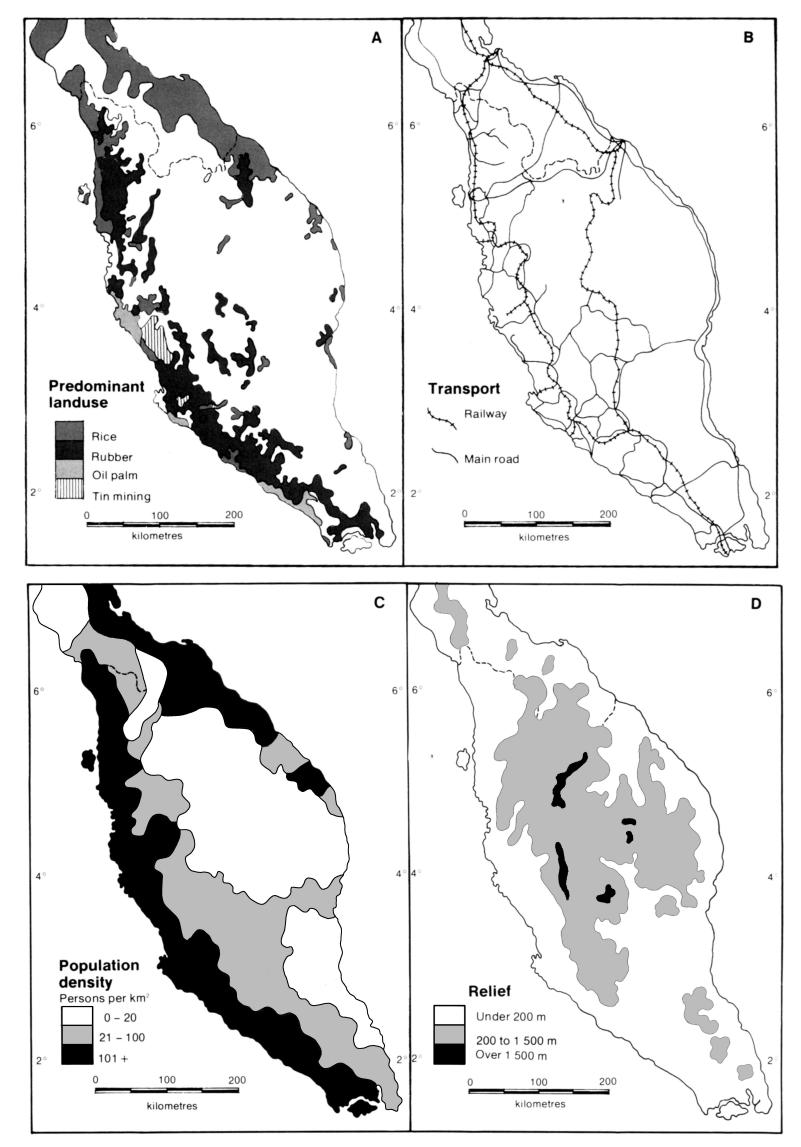


Turn over

B7. Contemporary issues in geographic regions

(b) Structured question

The four maps show aspects of the Malay Peninsula in western Malaysia.



[Source: J C R Camm and P G Irwin, (1982), Land, Man, Region: Regional systems of interacting systems, Melbourne: Longman-Cheshire, pages 120-121]