	_
N	00
4	0
4	5

Surname	Centre Number	Candidate Number
Other Names		0



GCSE

4242/03



GEOGRAPHY (Specification B) HIGHER TIER UNIT 2 SECTION A

P.M. WEDNESDAY, 8 June 2016 30 minutes

For Exa	aminer's us	e only
Question	Maximum Mark	Mark Awarded
1.	30	

This paper is to be collected in after 30 minutes.

INSTRUCTIONS TO CANDIDATES

Use black ink or black ball-point pen.

Write your name, centre number and candidate number in the spaces at the top of this page.

Answer **all** parts of this question in parts (a) to (d). There is a choice in part (e).

Write your answers in the spaces provided in this booklet.

If additional space is required you should use the continuation lines at the end of this booklet. The question number(s) should be clearly shown.

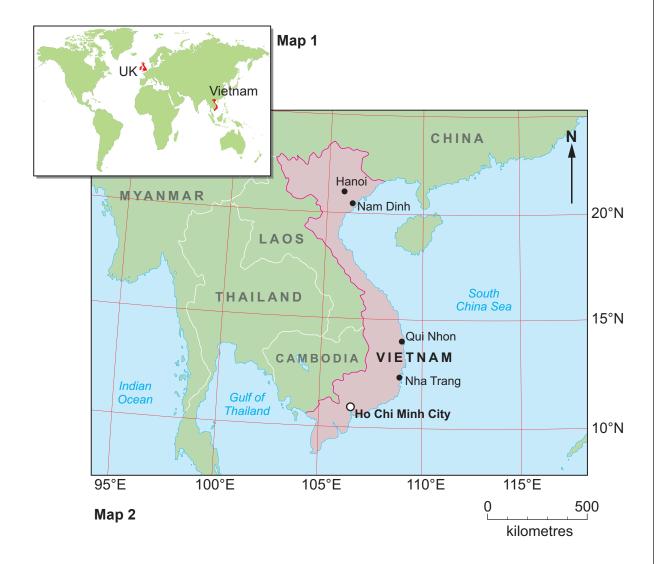
INFORMATION FOR CANDIDATES

The number of marks is given in brackets [] at the end of each question or part-question.

You are reminded that assessment will take into account the quality of written communication used in the case study question.

BLANK PAGE

1. Study maps 1 and 2 below. Map 2 shows the location of major cities in Vietnam. Vietnam is a Newly Industrialised Country (NIC) in South East Asia.



(a) Use Map 2 to describe the location of Ho Chi Minh City.	[3]

© WJEC CBAC Ltd. (4242-03) Turn over.

(b) Vietnam is experiencing growth in secondary industry. This is partly due to multi-national companies (MNCs), such as Samsung, moving to the country.

What is meant by the term secondary industry? Tick () the correct statement below. [1]

	Tick (✓)
It provides services to other people or industries.	
When raw materials are extracted from the land or sea.	
It involves manufacturing of products.	

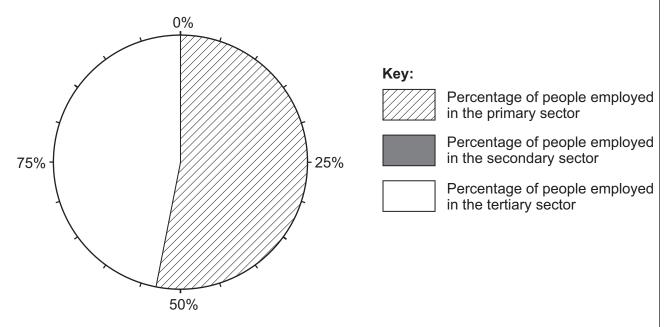
(c) Vietnam's employment structure is changing.

(i) Complete Pie Chart 3, below, using information from this table.

[2]

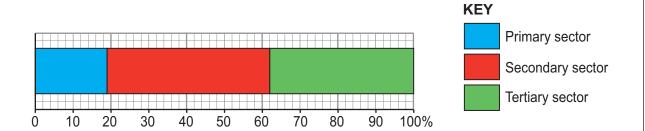
	Secondary	Tertiary
Vietnam	15	32

Pie Chart 3 – The employment structure of Vietnam



Study Graph 4 below. Gross Domestic Product (GDP) is a measure of a country's wealth.

Graph 4 – The percentage of GDP that is created by each sector of the economy in Vietnam




(ii)	Outline th Use figur				en s	econdary en	nployment	and G	DP in Vi	etnam. [2]
•										
(iii)	Suggest developm		the	growth	of	secondary	industry	may	assist	Vietnam's [3]
		•••••								
***********	•••••	••••••		•••••	•••••			•••••	• • • • • • • • • • • • • • • • • • • •	

© WJEC CBAC Ltd. (4242-03) Turn over.

(d) Study Photograph 5 below. The availability of land and transport links are important factors for the location of the factory shown in Photograph 5.

Photograph 5 – A new MNC factory in Ho Chi Minh City



(i)	Suggest other factors that may have attracted this MNC to Vietnam.	[5]
•••••		
•••••		
•••••		
•••••		

Ξха	m	in	er
Ω	nl	v	

(ii)	MNCs sometimes close factories and move to another country. Describe two different impacts of the closure on the local area.	[6]

(e)	Case	estudies		
	Ansv	ver only one of the questions, either (i) or (ii).		
	Eith	er,	Tick (√) one box	
	(i)	A case study of a water supply issue crossing international boundaries (a trans-boundary water issue).		
		 Describe the issue. Explain why people have different views about attempts to resolve the issue. 		
	Or,			
	(ii)	A case study of management of climate change at an international scale.		
		 Describe attempts that have been made to manage climate change at an international scale. Explain why there are different views about how climate change can be managed at an international scale. 	[8]	
			[0]	
	•••••			
	••••			
	•••••			
	•••••			
	•••••			

End of Theme 3

30

END OF PAPER

© WJEC CBAC Ltd. (4242-03) Turn over.

For continuation only.	Examiner only

BLANK PAGE