Surname	Centre Number	Candidate Number
Other Names		0



### **GCSE**

4232/02



## GEOGRAPHY (Specification A) HIGHER TIER

**UNIT 2: Options Geography** 

P.M. WEDNESDAY, 3 June 2015

1 hour 15 minutes

	For Examiner's use only					
	Theme	Max Mark	Mark /20	SPaG	SPaG mark/4	Total /24
Section A	7.	20		4		
	8.	20		4		
	9.	20		4		
Section B	10.	20		4		
	11.	20		4		
	12.	20		4		
				-	Overall Total	72

### **INSTRUCTIONS TO CANDIDATES**

Use black ink or black ball-point pen.

Write your name, centre number and candidate number in the spaces at the top of this page.

Answer one question from Section A, one from Section B and one other.

Answer **no more** than **three** questions.

Write your answers in the spaces provided in this booklet. Where the space is not sufficient for your answer, continue the answer at the back of the book, taking care to number the continuation correctly.

#### **INFORMATION FOR CANDIDATES**

The number of marks is given in brackets at the end of each question or part-question.

You are reminded that assessment will take into account the quality of written communication used in your answers that involve extended writing.

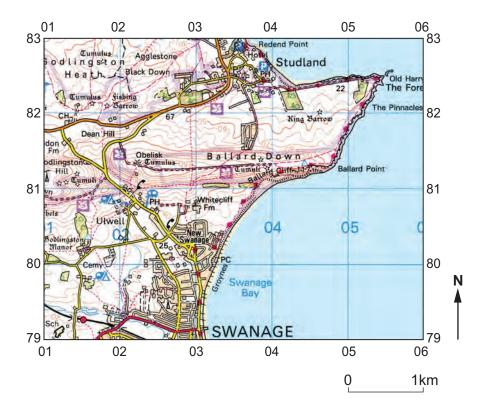
In addition, your ability to spell, punctuate and use grammar accurately will be assessed in your answer to the last sub-question of each theme.

### **SECTION A - PHYSICAL OPTIONS**

Answer at least one question from this section, but no more than two.

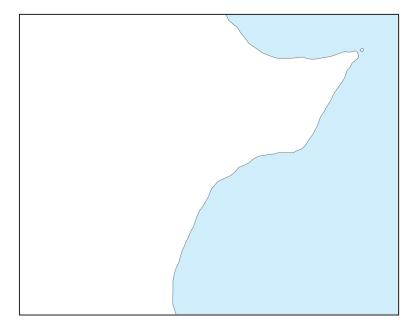
### **Theme 7 – Our Changing Coastline**

(a) Study the OS map of part of the Dorset coastline in southern England.
 A full key appears on page 32.

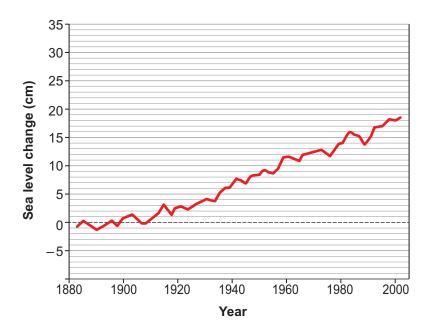


(i)	Describe the relief in grid square 0381.	[2]

(ii) Using evidence from the OS map, and your own knowledge, annotate the sketch below to explain why headlands and bays form along this coastline. [4]



4232 020003 (b) Study the information below that shows recent changes in global sea level.



Explain the changes in global sea level shown by the graph.	[6]

	.,
	č
$\alpha$	č
3	Ċ

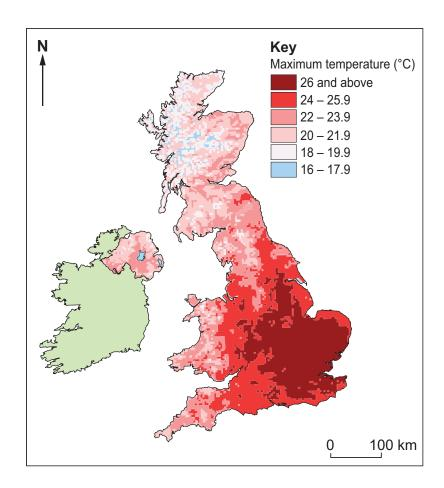
(c)	Describe how soft engineering can be used to manage the coastline.  Explain the <i>advantages</i> and <i>disadvantages</i> of soft engineering in an area (or areas) of coastline you have studied.  [8 + 4]	Examiner only
	Marks for spelling, punctuation and the accurate use of grammar are allocated to this question.	8 4
		25
		4 4 2 3 2 3 2 3 2 5 2 3 2 5 2 3 2 5 5 5 5 5

**End of Theme 7 question** 

Turn over.

### Theme 8 - Weather and Climate

**2.** (a) Study the map below. It shows the maximum temperatures experienced in the UK in July 2006.



(i)	Describe the pattern shown on the map.	[2]
•••••		•••••
		· · · · · · · ·



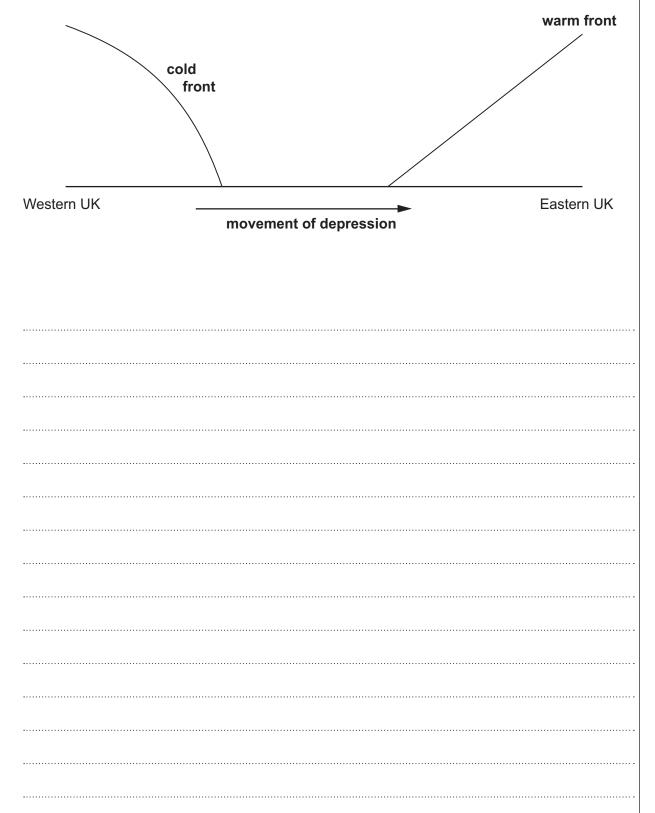
4232 020007

© WJEC CBAC Ltd. (4232-02) Turn over.

(b) Explain why low pressure systems (depressions) bring variations in the weather as they move across the UK.

You **must** add information to the diagram to support your answer.

[6]



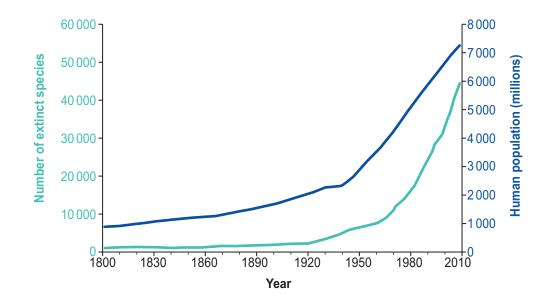
	_
	č
7	
က	$\subset$

Describe how weather hazards can affect the envir countries) you have studied.	[8 + 4]
Marks for spelling, punctuation and the accurate question.	use of grammar are allocated to this

Turn over. © WJEC CBAC Ltd. (4232-02)

## Theme 9 – Living Things

3. (a) Study the graph which shows the relationship between population growth and the number of species that have become extinct between 1800 and 2010.



(i)	Describe the relationship shown in the graph.	[2

(ii) Study the photograph below which shows an area that has been mined in a tropical rainforest. Annotate the photograph to describe how people can have a negative impact on the environment within this ecosystem. [4]



4232 020011

(b)	Explain why a named ecosystem needs to be managed more sustainably in the future. [6	]
•••••		
•••••		
•••••		-
•••••		
••••		
		-

4232	020013

(c)	Explain why the global distribution of large scale ecosystems (biomes) is influenced by climate.	Examine only	r
	You <b>must</b> refer to more than one large scale ecosystem (biome) in your answer. [8 + 4]		
	Marks for spelling, punctuation and the accurate use of grammar are allocated to this question.		
		8 4	
•••••			
•••••			4232
•••••			
•••••			
•••••			
•••••			

**End of Theme 9 question** 

Turn over.

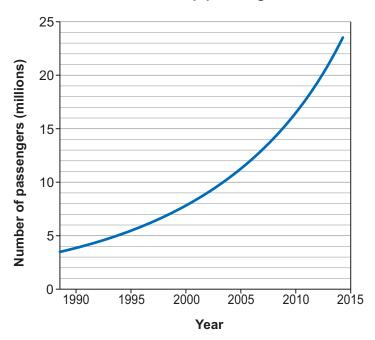
### **SECTION B - HUMAN OPTIONS**

Answer at least one question from this section, but no more than two.

#### Theme 10 - Tourism

**4.** (a) Study the graph below which shows the number of cruise ship passengers carried worldwide between 1990 and 2015.

### The number of cruise ship passengers worldwide




(i)	) Describe the trend shown on the graph.		

4232 020015

Examiner only

Study the photographs below which show cruise ships at ports in a Caribbean island. Annotate the photographs to suggest some impacts of cruise holidays in this (ii) region.





Turn over. © WJEC CBAC Ltd. (4232-02)

(b)	Describe how tourism has changed in recent years. Use one or more named locations to support your answer.	[6]
************		
•••••		
•••••		

What are the impacts of the development of tourism on people in two regions at different  $\left| \frac{\mathsf{Examiner}}{\mathsf{onlv}} \right|$ (c) levels of economic development?

Use named regions to support your answer. Label the regions correctly on the map.

[8 + 4]

Marks for spelling, punctuation and the accurate use of grammar are allocated to this question.

•		
	8	4


Examiner only

**End of Theme 10 question** 

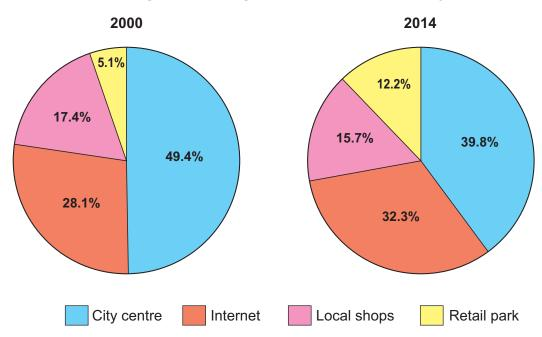
# **BLANK PAGE**

© WJEC CBAC Ltd. (4232-02) Turn over.

## Theme 11 - Retail and Urban Change

**5.** (a) Study the graphs below. They show where retailing occurs in a city and the changes that have taken place.

## Percentage of shopping in different parts of the city

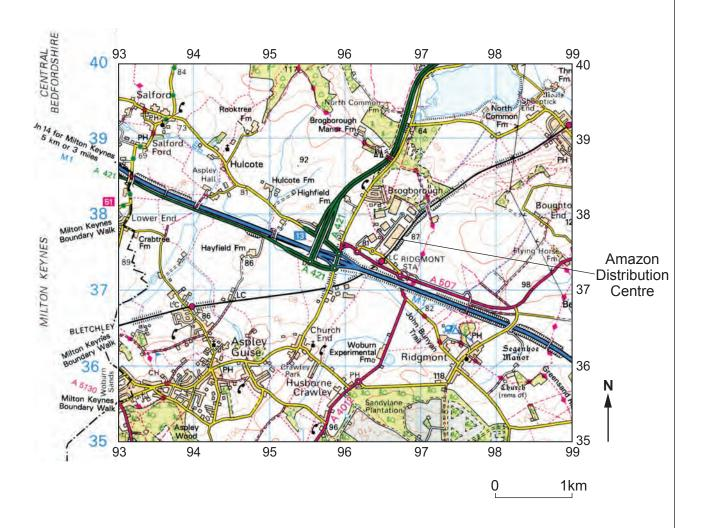


(i)	Describe the main changes shown by the graphs.	[2]
***********		
•••••		

(ii) Amazon is a large internet retailer. Look at the map which shows the location of the Amazon Distribution Centre on the outskirts of Milton Keynes in England.

A full key appears on page 32.

Annotate the map to suggest why this site was chosen by Amazon for a Distribution Centre. [4]



(b) Study the map and photograph below. They show part of Liverpool city centre which has been regenerated in recent years.

## **Liverpool City Centre**



**Liverpool One Shopping Centre** 



Examiner only

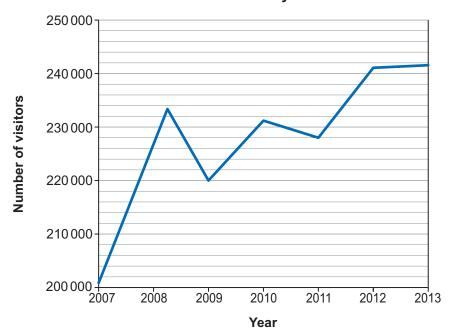
regenerating a city centre can bring advantages to people.				
	····•			

(c)	Describe how increasing consumer choice in Europe can have impacts on people in developing countries. [8 + 4]	Examine only		
	Marks for spelling, punctuation and the accurate use of grammar are allocated to this question.			
<u></u>		8	4	ļ
•••••				
•••••				
•••••				
•••••				
•••••				
•				
•••••				
	End of Theme 11 question			

## Theme 12 – Economic Change and Wales

**6.** (a) Study the graph below.

## Number of visitors to the Royal Welsh Show

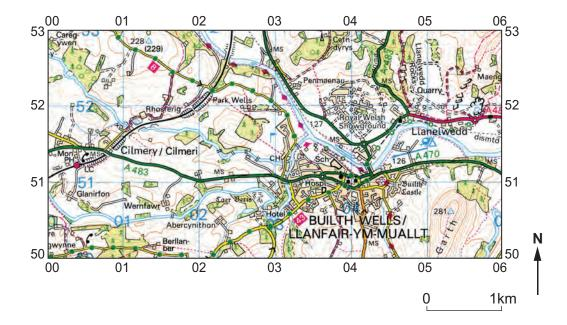


(i)	Describe the changes shown by the graph.	[2]

© WJEC CBAC Ltd. (4232-02) Turn over.

(ii) The OS map shows the location of the Royal Welsh Showground in Llanelwedd.A full key appears on page 32.

Annotate the map to identify **two** advantages of this location as the permanent site for the Show. [4]



(b) Read the information below about investment in renewable energy in Wales.

## Royal Welsh Show: Welsh investing millions in renewables

Monday 23 July 2012

Farmers in Wales are investing millions of pounds in income-generating renewable energy schemes.

It is predicted that renewable energy will play an increasingly crucial role in the future of Welsh farming as a secondary income.



Describe the presence of the p	nysical factors that are encour es.	raging people in Wales t	o invest in renewable [6]

(c) D	escribe ways in which farming has changed in Wales. xplain the social impact of such changes.	8 + 4]	Exan on	miner nly
M qu	flarks for spelling, punctuation and the accurate use of grammar are allocated tuestion.	to this		
			8	4
<u></u>				
	End of Theme 12 que	etion		

**END OF PAPER** 

For continuation only.	Examiner only

Examiner only

# **BLANK PAGE**

© WJEC CBAC Ltd. (4232-02) Turn over.

### OS Landranger® (1:50 000 scale)

## Map symbols

