Surname	Centre Number	Candidate Number
Other Names		0



GCSE

4232/01



GEOGRAPHY

(Specification A) **FOUNDATION TIER**

UNIT 2: Options Geography

P.M. WEDNESDAY, 3 June 2015

1 hour 15 minutes

	For Examiner's use only					
	Theme	Max Mark	Mark /20	SPaG	SPaG mark/4	Total /24
Section A	7.	20		4		
	8.	20		4		
	9.	20		4		
Section B	10.	20		4		
	11.	20		4		
	12.	20		4		
					Overall Total	72

INSTRUCTIONS TO CANDIDATES

Use black ink or black ball-point pen.

Write your name, centre number and candidate number in the spaces at the top of this page.

Answer one question from Section A, one from Section B and one other.

Answer **no more** than **three** questions.

Write your answers in the spaces provided in this booklet. Where the space is not sufficient for your answer, continue the answer at the back of the book, taking care to number the continuation correctly.

INFORMATION FOR CANDIDATES

The number of marks is given in brackets at the end of each question or part-question.

You are reminded that assessment will take into account the quality of written communication used in your answers that involve extended writing.

In addition, your ability to spell, punctuate and use grammar accurately will be assessed in your answer to the last sub-question of each theme.

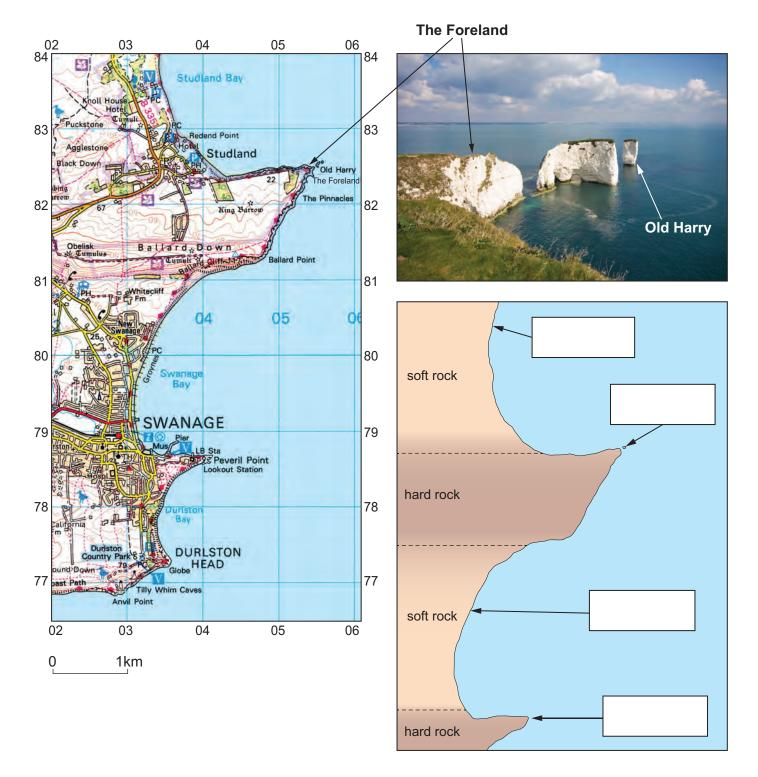
SECTION A - PHYSICAL OPTIONS

Answer at least one question from this section, but no more than two.

Theme 7 – Our Changing Coastline

1. (a) Study the OS map extract and the photograph below. They show part of the Dorset coastline in southern England.

A full key appears on page 28.



4232 010003

	below.			<u>ne</u> the correct answer [1]
	0481 0	9582 8205		
(ii)	The Foreland is along this coast		e photograph only to identi	fy two other landforms [2]
(iii)	Attrition is one process of attrit		hat occurs along this co	pastline. Describe the
The (i)	Use the OS ma		stline shown on the OS mand the os mand the os mands or words in the one.	
	Use the OS ma	ip to put the followir	ng names or words in the ne.	correct box to identify
	Use the OS ma some of the fea Peveril Point This coastline is Use the sketch	sp to put the following tures of this coastling sandy beach are smade up of hard a map and your own here.	ng names or words in the ne. beach with groynes	correct box to identify [4] Old Harry
(i)	Use the OS ma some of the fear Peveril Point This coastline is Use the sketch	sp to put the following tures of this coastling sandy beach are smade up of hard a map and your own here.	ng names or words in the ne. beach with groynes and soft rock. knowledge to explain how	correct box to identify [4] Old Harry these rock types have
(i)	Use the OS ma some of the fear Peveril Point This coastline is Use the sketch	sp to put the following tures of this coastling sandy beach are smade up of hard a map and your own here.	ng names or words in the ne. beach with groynes and soft rock. knowledge to explain how	correct box to identify [4] Old Harry these rock types have
(i)	Use the OS ma some of the fear Peveril Point This coastline is Use the sketch	sp to put the following tures of this coastling sandy beach are smade up of hard a map and your own here.	ng names or words in the ne. beach with groynes and soft rock. knowledge to explain how	correct box to identify [4] Old Harry these rock types have
(i)	Use the OS ma some of the fear Peveril Point This coastline is Use the sketch	sp to put the following tures of this coastling sandy beach are smade up of hard a map and your own here.	ng names or words in the ne. beach with groynes and soft rock. knowledge to explain how	correct box to identify [4] Old Harry these rock types have
(i)	Use the OS ma some of the fear Peveril Point This coastline is Use the sketch	sp to put the following tures of this coastling sandy beach are smade up of hard a map and your own here.	ng names or words in the ne. beach with groynes and soft rock. knowledge to explain how	correct box to identify [4] Old Harry these rock types have

(c)	Describe how soft engineering has been used to manage the coastline in an area (or areas) you have studied. [6 + 4]	Exa
	Marks for spelling, punctuation and the accurate use of grammar are allocated to this question.	
		6
•••••		
	End of Theme 7 question	

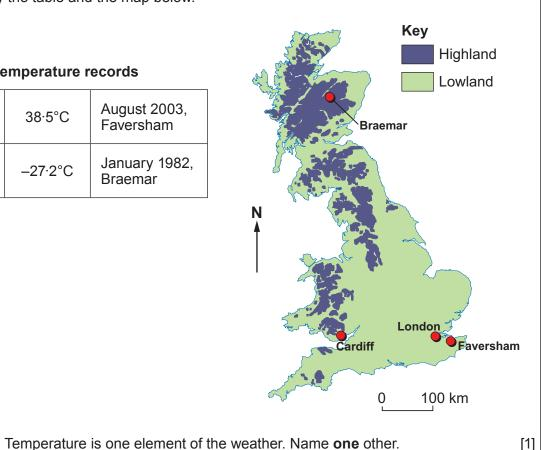
Examiner only

Theme 8 - Weather and Climate

Study the table and the map below. 2.

UK temperature records

Highest daily temperature	38·5°C	August 2003, Faversham
Lowest daily temperature	–27·2°C	January 1982, Braemar



	Temperature to one element of the weather. Name one other.	L '.
(ii)	Describe the location of Faversham.	[2]
(iii)	Explain why the lowest temperature is at Braemar. Use the map to help you.	
•••••		

4232 010005

Turn over. © WJEC CBAC Ltd. (4232-01)

(b)	Suggest how very low temperatures can affect supplies in the UK.	t both the transport system and power [4]
	Transport:	
	Power supplies:	
(c)	Study the diagram below. It shows a cross-section (low pressure) are associated with wind, cloud and	
		warm front
	cold	4
	front	3 🚜
		2
col	der denser air 1	colder denser air

the moist air cools	
clouds are formed	
warmer moist air	
water vapour in the air condenses	
the moist air rises	

	7
2	
က	
2	~

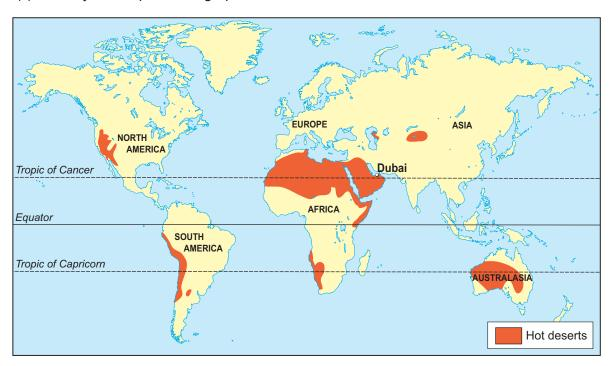
End of Theme 8 question

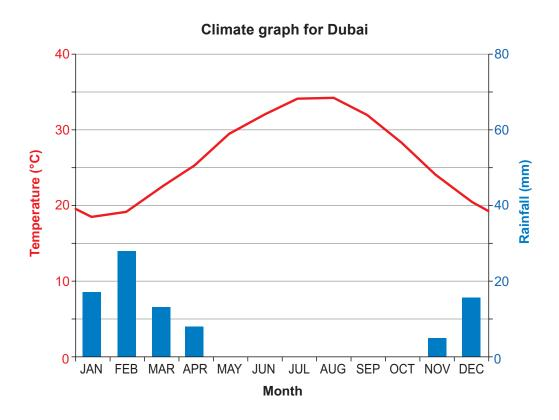
(ii)	Describe how stormy conditions associated with depressions can affect people in an area (or areas) you have studied. [6 + 4]	Exa	min only	er
	Marks for spelling, punctuation and the accurate use of grammar are allocated to this question.			7
•••••		6	4	
•••••				
••••••				
				4232
•••••				
•••••				

Turn over. © WJEC CBAC Ltd. (4232-01)

Theme 9 - Living Things

3. (a) Study the map and the graph below.





(i)	Name the continent which has the largest hot desert.	[1]
(ii)	Describe the pattern of temperature shown on the graph.	[2]
(iii)	Use the graph to suggest how the rainfall pattern in a hot desert makes it difficu	It for
	living things to survive.	[3]

4232 010009 (b) Study the diagram below which shows that ecosystems include both living and non-living parts.

Atmosphere Solar energy Tertiary consumers Secondary consumers Primary consumers Decomposers

Rocks

(i) Identify **two** living parts and **two** non-living parts of an ecosystem in the diagram. Write your answers in the correct columns below using only the terms in the diagram.

[4]

Living	Non-living
1.	1.
2.	2.

Explain the following links shown in the diagram.	[4]
The link between solar energy and producers:	
	• • • • • • •
The link between producers and primary consumers:	

Soil

(ii)

	_
	Ξ
8	$\stackrel{\sim}{\sim}$
Ñ	-
4	ċ

End of Theme 9 question

Marks for spelling, punctuation and the accurate use of grammar are allocated to the question. Name of large scale ecosystem:	one large scale ecosystem (biome) you have studied describe how climate influving parts.	ences [6 + 4]
Name of large scale ecosystem:		to this
	ne of large scale ecosystem:	
		••••••
		••••••

© WJEC CBAC Ltd. (4232-01) Turn over.

SECTION B - HUMAN OPTIONS

Answer at least **one** question from this section, but no more than **two**.

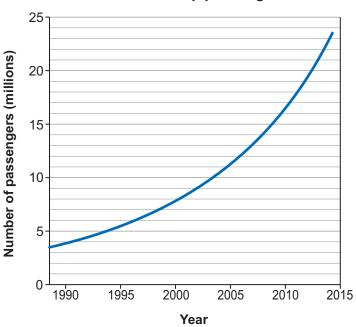
Theme 10 - Tourism

4. (a) A tourist resort that is completely separated from the local community is known by which term? <u>Underline</u> the correct answer below. [1]

mass tourism ecotourism tourist enclave

(b) Study the graph and the map below.

The number of cruise ship passengers worldwide



Route taken by a cruise ship in the Caribbean




Examin	е
only	

(i)	Describe the trend shown on the graph.	[2]	·
•••••			
(ii)	Use the map to describe the location of Grand Turk.	[3]	

© WJEC CBAC Ltd. (4232-01) Turn over.

(c) Study the photographs below which show cruise ships at ports in the Caribbean.



Cruise holidays are an example of package holidays.

(i)



in į	ggest how pack places such as swer.	kage holidays ma s the Caribbean	ay cause probl . You may us	ems for people ar e the photograph	nd the environment ns to support your [4]
•••••					

•••••					
•••••					
•••••					
•••••					
•••••					
•••••					

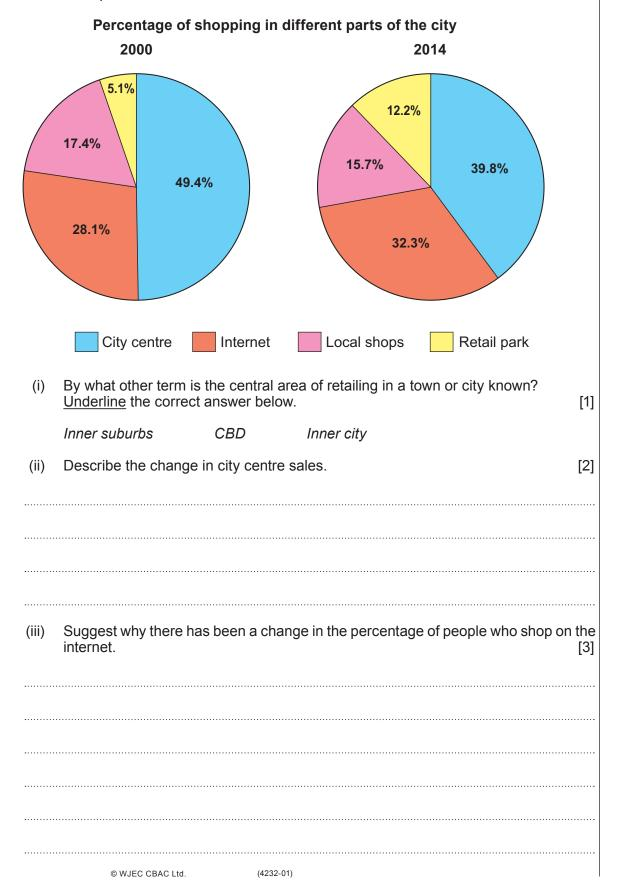
	(ii)	Tourism can also create benefits in areas such a Match the following statements to show some completed for you.		d
		Nature Reserves are established	so that standards of living improve.	
		Main roads are constructed	so local culture is preserved.	
		More schools and hospitals are built	so infrastructure is improved.	
		Beaches are kept clean	so wildlife is protected.	
		Traditional crafts are promoted	so they get 'Blue Flag' status.	
(d)		ribe how tourism has changed in recent years. Us your answer.	se one or more named locations to [6 + 4]	
	Mark ques	s for spelling, punctuation and the accurate use tion.	e of grammar are allocated to this	
				6

End of Theme 10 question

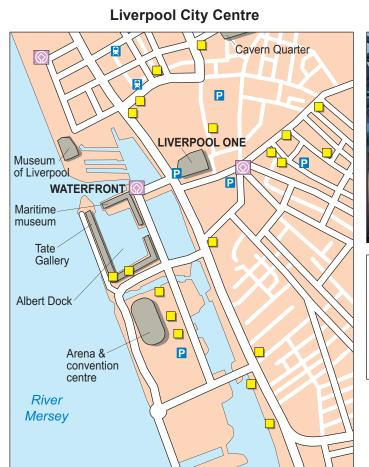
Turn over.

Theme 11 - Retail and Urban Change

5. (a) Study the graphs below. They show where retailing occurs in a city and the changes that have taken place.



(b) Study the map and the photograph below. They show part of Liverpool city centre which has been regenerated in recent years.



Liverpool One Shopping Centre



KEY

- Rail Station
- World Heritage Site
- Parking
- Hotel

(i) Complete the table below to identify different examples of the **four** features that may attract more people to this city centre. Use map evidence only. [4]

Features	Examples
Public transport	
Culture	
Accommodation	
Retailing	

	(ii) Explain how regenerating city centres can make them more appealing for shoppers. [4]	Examiner only
(c)	European countries import products like bananas from the Caribbean and clothes from Bangladesh. Increasing consumer choice in Europe has effects on people who live in developing countries. Describe these effects using examples. [6 + 4] Marks for spelling, punctuation and the accurate use of grammar are allocated to this question.	6 4

End of Theme 11 question

BLANK PAGE

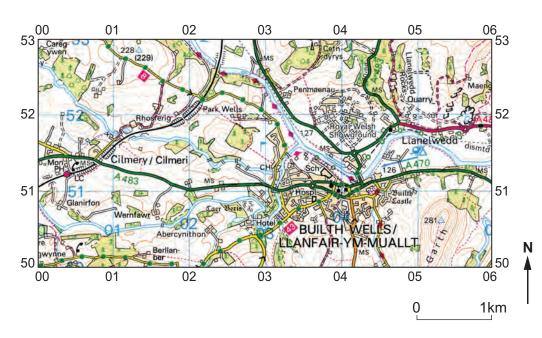
© WJEC CBAC Ltd. (4232-01) Turn over.

Theme 12 - Economic Change and Wales

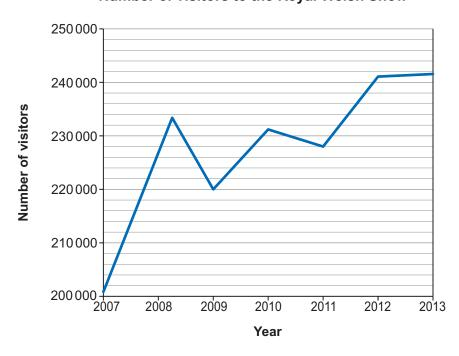
6. (a) Study the OS map extract and the graph below.

A full key appears on page 28.

The site of the Royal Welsh Showground



Number of visitors to the Royal Welsh Show



(i)	Use the key on page 28 to identify the following OS map symbol in grid squ 0251.	iare [1]
(ii)	Use the OS map extract only to describe the site of the Royal Welsh Showgrou	[2]
(iii)	Describe the trend in the number of visitors to the Royal Welsh Show.	[3]
•••••		
•••••		
•••••		

(b) The Royal Welsh Show promotes farming, forestry, conservation and rural industries. Study the information and the photographs below.

The Royal Welsh Show

The Royal Welsh Show has played a role in the development of farming and the rural (countryside) economy in Wales since 1904.

It aims to:

- promote farming, forestry and other rural industries
- promote conservation
- advance science and research

Some of the companies who exhibited at last year's show

AB Tools
Abbey Machines
Cowpots (dairy ice cream)
Snowdonia Cheese
Cywain Fisheries
Aeolus Power

The Grand Parade in the main ring



Young Handlers Competition

Suggest how the Royal Welsh Show benefits the rural economy of Wales.	. [4]

(c)	(i)	Wales uses both non-renewable and renewable sources of energy to supply its
		current energy needs.

Put the following types of energy in the correct columns below. [4] biomass coal wind tidal solar

nuclear natural gas waste

Non-renewable	Renewable

	(ii)	Explain why Wales is well-suited to produce energy from renewable sources. Use a named place or places to help your answer. [6 + 4]	Exar or	mine nly	•
		Marks for spelling, punctuation and the accurate use of grammar are allocated to this question.			
			6	4	
•••••					
•••••					
•••••					
•••••		End of Theme 12 question			

END OF PAPER

For continuation only.	Examiner only

BLANK PAGE

© WJEC CBAC Ltd. (4232-01) Turn over.

OS Landranger® (1:50 000 scale)

Map symbols

