Surname	Centre Number	Candidate Number
Other Names		0



GCSE

4232/01

GEOGRAPHY (Specification A) FOUNDATION TIER UNIT 2: Options Geography

A.M. WEDNESDAY, 12 June 2013

1 hour 15 minutes

	For Examiner's Use Only		
	Theme 7	20	4
Section A	Theme 8	20	4
	Theme 9	20	4
	Theme 10	20	4
Section B	Theme 11	20	4
	Theme 12	20	4
	TOTAL	60	12

INSTRUCTIONS TO CANDIDATES

Use black ink or black ball-point pen.

Write your name, centre number and candidate number in the spaces at the top of this page.

Answer one question from Section A, one from Section B and one other.

Answer **no more** than **three** questions.

Write your answers in the spaces provided in this booklet. Where the space is not sufficient for your answer, continue the answer at the back of the book, taking care to number the continuation correctly.

INFORMATION FOR CANDIDATES

The number of marks is given in brackets at the end of each question or part-question.

You are reminded that assessment will take into account the quality of written communication used in your answers that involve extended writing.

In addition, your ability to spell, punctuate and use grammar accurately will be assessed in your answer to the last sub-question of each theme.

SECTION A - PHYSICAL OPTIONS

Answer at least **one** question from this section, but no more than **two**.

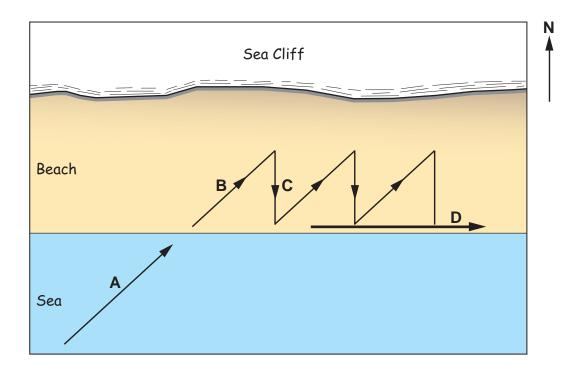
Theme 7 – Our Changing Coastline

1. (a) Study the photograph below.



(i)	Name the landform shown on the photograph. Underline the correct answer below.		[1]		
	spit	cliff	stack		
(ii)	Describe ho	w sea cond	ditions may	contribute to erosion along this coastline.	[2]
(iii)	Explain how erosion.	the type	of rocks, sh	own on the photograph, can also result in ra	apio [3]

(b) Study the diagram below which shows the process of longshore drift.



Match the letters on the diagram to **four** correct statements below to explain the process of longshore drift. **Two** statements are incorrect. [4]

Letter	Statement
	Direction of longshore drift
	Backwash
	Waves approach the beach from the south east
	Waves approach the beach from the south west
	Swash
	Material is carried up the beach under gravity

© WJEC CBAC Ltd. (4232-01) Turn over.

(c) A groyne is a wooden or concrete structure built on a beach. Study the photograph below.



Explain one advantage and one disadvantage of building groynes on a beach.	[4]
Advantage	
	••••••••
	• • • • • • • • • • • • • • • • • • • •
Disadvantage	

	4
~	\succeq
m	2
\sim	=

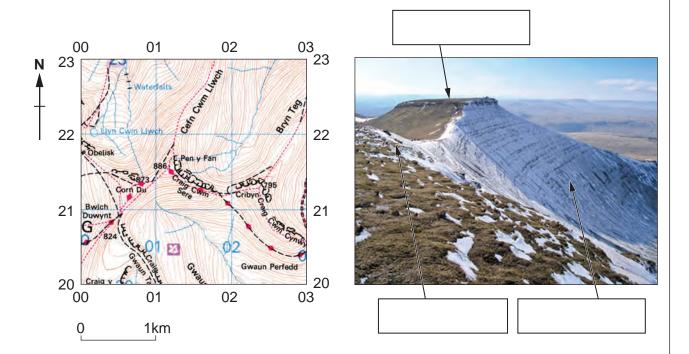
End of Theme 7 question

(d)	Explain how rising sea levels may affect people. Use one or more examples to help your answer. [6+4]		exam on	niner ly
	Marks for spelling, punctuation and the accurate use of grammar are allocated to thi question.			4
			6	4
•••••				
				4232
•••••				
		-		

Turn over. © WJEC CBAC Ltd. (4232-01)

Theme 8 – Weather and Climate

2. (a) Study the OS map and the photograph below (a full key is given on page 28).



(i) Give the height of Pen y Fan. [1]

(ii) Pen y Fan is the highest peak in this part of Wales.

Add the following words to the correct boxes on the photograph. [2]

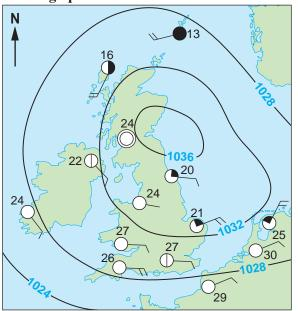
steep slope summit rocky outcrops


(iii)	State three ways in of Wales.	which the weat	her on Pen y Fa	ın may be differe	ent to lower	areas [3]
(iv)	Use words from th	ne list below to c	complete the fo	llowing paragraj	ph.	[4]
warmei	r shadow latitude	high sunshine	milder colder	altitude aspect	low	
	The slope shown	on the photogra	ph is north fac	eing. In winter, s	lopes which	ı face
	north are		s is because the	slope is in		and
	the sun is	in tl	ne sky. The nai	me given to the	direction a	slope
	faces is its					

© WJEC CBAC Ltd. (4232-01) Turn over.

(b) Study the map and photograph below.

High pressure over the UK in summer







Explain one of them.	[4]
Weather condition 1:	
Weather condition 2:	
Explanation:	
	· · · · · ·
	· · · · · ·

	o
	Ċ
CI	
n	

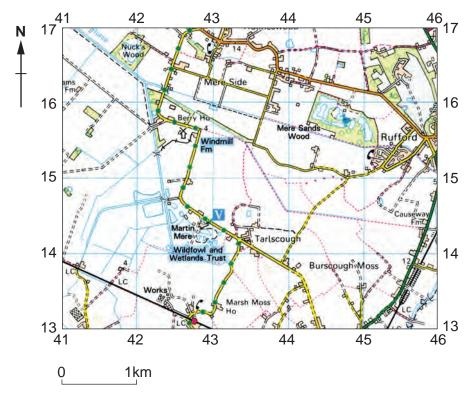
End of Theme 8 question

(c)	Explain how technology can be used to reduce the effects of any two weather hazards. Use examples to help your answer. [6+4]		miner nly	
	Marks for spelling, punctuation and the accurate use of grammar are allocated to this question.	6	4	
•••••				
			4232	
		1		

Turn over. (4232-01) © WJEC CBAC Ltd.

Theme 9 – Living Things

3. (a) Study the OS map and the photographs below which show Martin Mere Wildfowl and Wetlands Trust (a full key is given on page 28).







(i) Identify the following OS map symbol in grid square 4415. Underline the correct answer below.



[1]

Visitor centre

Nature reserve

Picnic site

(ii)

How does the map show that the land around Martin Mere is flat and low lying?

4232 010011

Examiner only

•••••		[2]
(iii)	Use the photographs to suggest why the many types of wildlife.	is small ecosystem is a good location for [3]
•••••		
(iv)	Match the following statements to show like these should be protected. One has been completed for you.	wwhy many people argue that ecosystems [4]
	Ecosystems provide people with benefits	which will create money for conservation.
	Key services include plants	which can make ecosystems unsustainable.
	Small scale tourist projects are developed	which can increase the numbers of plants and animals.
	Ecosystems and wildlife are conserved	which can be used for medicines.
	Some natural resources can be over used	which scientists describe as key services.

© WJEC CBAC Ltd (4232-01) **Turn over.**

(i)	Describe the evidence to show that it has been used in an unsustainable way. [4]

•••••	

(ii)	Explain two effects on local people of this unsustainable use. [6+4
	Marks for spelling, punctuation and the accurate use of grammar are allocated to this question.
	questioni

•••••	
•••••	

•••••	
•••••	

•••••	

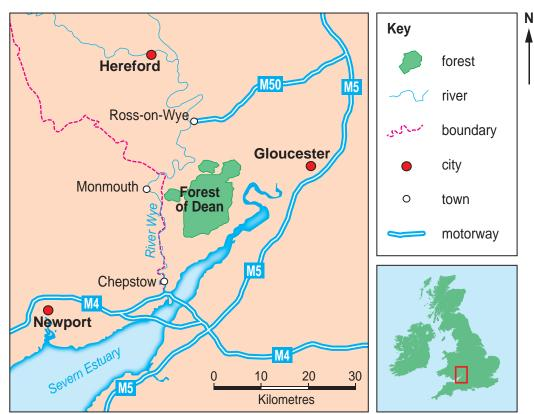
4232 010013

SECTION B – HUMAN OPTIONS

Answer at least one question from this section, but no more than two.

Theme 10 – Tourism

4. (a) Study the maps below which show the location of the Forest of Dean, a popular tourist destination.



(i) The Forest of Dean is in which part of England? Underline the correct answer below.

(ii)

[1]

south east north south west

[2]

City:

Town:

(iii) State **three** other facts about the location of the Forest of Dean.

Name the nearest city and the nearest town to the Forest of Dean.

[3]

© WJEC CBAC Ltd (4232-01) Turn over.

(b) Both physical and human factors affect the nature of tourism. Put the following factors in the correct column below.

[4]

cost culture climate sporting events

landscape transport links

Physical factors	Human factors

(c) Study the photographs below of the Forest of Dean.





	Suggest how one physical and one human factor make this area popular with visitor	
	Physical factor	[4]
•••••		
	Human factor	
•••••		
•••••		

(d)	Explain how tourism can bring advantages for both people and the economy. Use an example to help your answer. [6+4]		min nly	er
	Marks for spelling, punctuation and the accurate use of grammar are allocated to this question.	,		
•••••		6	4	
•••••				

© WJEC CBAC Ltd (4232-01) Turn over.

End of Theme 10 question

Theme 11 – Retail and Urban Change

5. (a) Study the photograph below. It shows some food products that may be purchased in the UK.



(i) What name is given to people who purchase these products in UK shops? [1] Underline the correct answer below.

	consumer	producer	importer	
(ii)	Why does the UK buy Give two reasons.	food products fron	n across the world?	[2]
	One:			
	Two:			
(iii)	Describe one environg from across the world.		used by the high demand	

[4]

(b) Study the photograph below. It shows a shopping centre on the outskirts of a city.



(i) Match the letters on the photograph to the correct descriptions below.

Letter	Statement		
	Accessible for customers and deliveries		
	Customers and workers live close by		
	Large floor space		
	Greenfield site		
	Plenty of room for car parks		

© WJEC CBAC Ltd (4232-01) Turn over.

(ii) Study the statement below.	E
We are making people use their cars to shop out of town on land that was once green fields.	
Give two reasons to explain why many people prefer to see retail developments in city centres rather than on the outskirts of cities. Use the statement and your own knowledge. [4]	
	-
	-

(c)	Explain why one regeneration scheme has taken place in a European city you have studied. [6+4]	Exai	min nly	er
	Marks for spelling, punctuation and the accurate use of grammar are allocated to this question.			
		6	4	
••••••				
•••••				
•••••				
•••••				

© WJEC CBAC Ltd. (4232-01) Turn over.

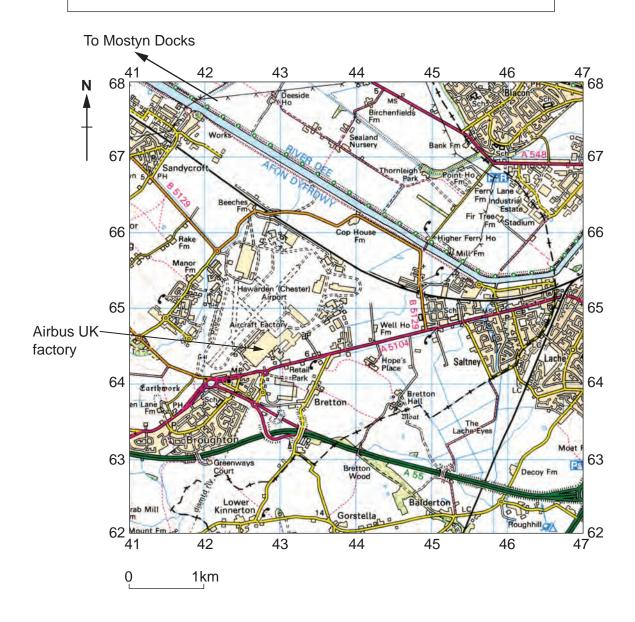
End of Theme 11 question

[1]

Theme 12 - Economic Change and Wales

6. (a) Read the following passage and study the OS map below (a full key is given on page 28).

Many aeroplane parts are made in Wales. These include the huge wings for the A380, made at Airbus UK, Broughton.



(i) In which grid square is the aircraft (Airbus UK) factory? Underline the correct answer below.

4264 4164 6442

© WJEC CBAC Ltd (4232-01)

(ii)	Name two primary/main roads that pass less than 2km from the factory.	[2]
After a onto a	ssembly, the wings are transported to Mostyn Docks, where they are loaded specially built ferry which takes them to Toulouse, France.	
(iii)	Explain why roads are important to a factory like this one.	[3]
	Study the photograph below of the Airbus UK factory.	
(iv)	Use the OS map and the photograph above to give two other reasons why the good site for the factory.	is is a [4]

(b) Study the figures below.

Percentage of people employed in the public sector

Year	2006	2007	2008	2009	2010
Percentage	29.7	29.4	29.1	30	30.8

Complete the following paragraph using words/figures from the box below. [4]

farmers	59.2%	private	secondary	miners	
primary	79.2%	nurses	tertiary pu	ıblic 69.	2%

In Wales employment can either be in the public or private sector. People working in the				
sector are employed	by the national or local government.			
This includes teachers and	. Many of these jobs provide			
services so they are also in the	sector.			
In 2010 the percentage of jobs in the private sector v	vas			

(c) Explain how patterns of work are changing in either the primary, secondary or tertiary sector in any area of Wales you have studied. [6+4]	Examiner only
Marks for spelling, punctuation and the accurate use of grammar are allocated to this question.	
	6 4
End of Theme 12 question	

END OF PAPER

Continuation only	Examiner only

 $\ensuremath{\mathbb{C}}$ WJEC CBAC Ltd.

Examiner only

BLANK PAGE

Acknowledgements

Section A

- ©Global Warming Images/Alamy
- ©Holmes Garden Photos/Alamy
- ©Crown copyright and/or database right All rights reserved. Licence number 100020034
- ©Webb Aviation
- ©Ashley Cooper/Alamy

Section B

- ©Steve Taylor ARPS/Alamy
- ©A.P.S. (UK)/Alamy
- ©Crown copyright and/or database right All rights reserved. Licence number 100020034

© WJEC CBAC Ltd. (4232-01) Turn over.

OS Landranger® (1:50 000 scale)

Map symbols

