

Thursday 22 May 2014 – Morning

GCSE GEOGRAPHY B (and Short Course)

B563/A772/01/02/RB Key Geographical Themes (Foundation and Higher Tier)

RESOURCE BOOKLET



INFORMATION FOR CANDIDATES

- The following abbreviations may be used:
 - MEDC More Economically Developed Country.
 - LEDC Less Economically Developed Country.
 - EU European Union which includes the United Kingdom.
- The questions tell you which resources you need to use.
- This document consists of 16 pages. Any blank pages are indicated.

INSTRUCTION TO EXAMS OFFICER/INVIGILATOR

• Do not send this Resource Booklet for marking; it should be retained in the centre or recycled. Please contact OCR Copyright should you wish to re-use this document.

CONTENTS OF THE RESOURCE BOOKLET

- Fig. 1 Geology of the area south of grid line 84 (B563, A772)
- Fig. 2 Old Harry at Handfast Point (B563, A772)
- Fig. 3 High Force, a landform on the River Tees (B563, A772)
- Fig. 4 Migration routes from Africa to Europe (B563)
- Fig. 5 Population change in Kenya, 1970 to 2030 (projected) (B563)
- Fig. 6 Sugar beet growing area and sugar factories in eastern England (B563, A772)
- Fig. 7 A sugar factory at Bury St Edmunds (B563, A772)
- Fig. 8 OS map extract of area around the sugar factory at Bury St Edmunds (B563, A772)
- Fig. 9 Changes in life expectancy and average income per person for selected countries from 1990 to 2010 (B563, A772)

Fig. 1 Geology of the area south of grid line 84

(For use with B563 Question 1 and A772 Question 1)

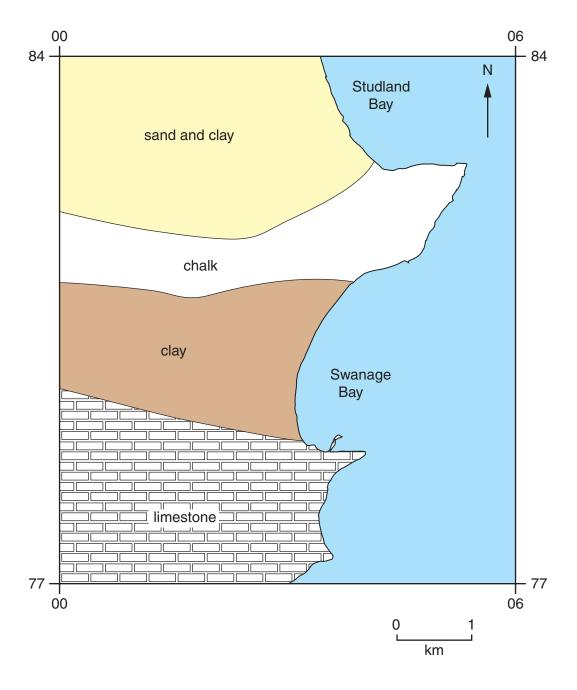


Fig. 2 Old Harry at Handfast Point

(For use with B563/01 Foundation Tier Question 1 and A772/01 Foundation Tier Question 1)



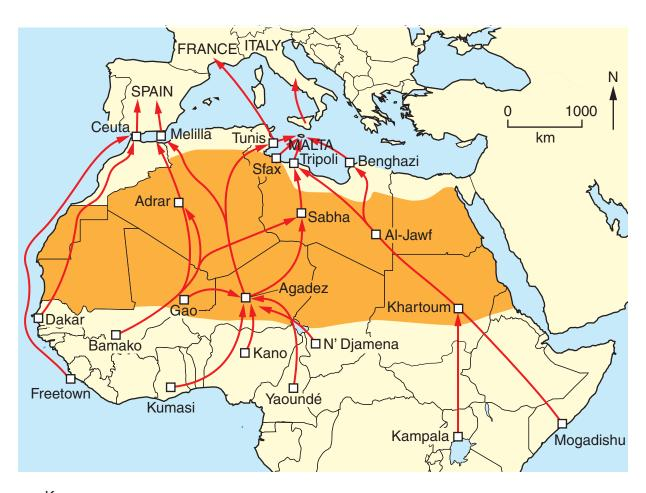
Fig. 3 High Force, a landform on the River Tees

(For use with B563 Question 1 and A772 Question 1)



Fig. 4 Migration routes from Africa to Europe

(For use with B563 Question 2)



Key:

= migration routes

□ = African settlements

= Sahara Desert

Fig. 5 Population change in Kenya, 1970 to 2030 (projected)

(For use with B563 Question 2)

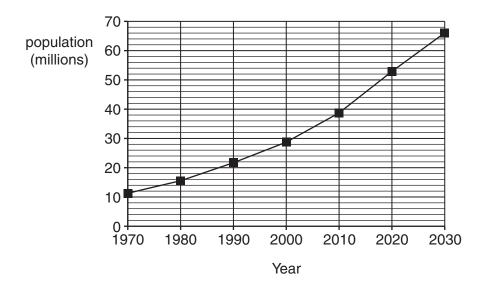
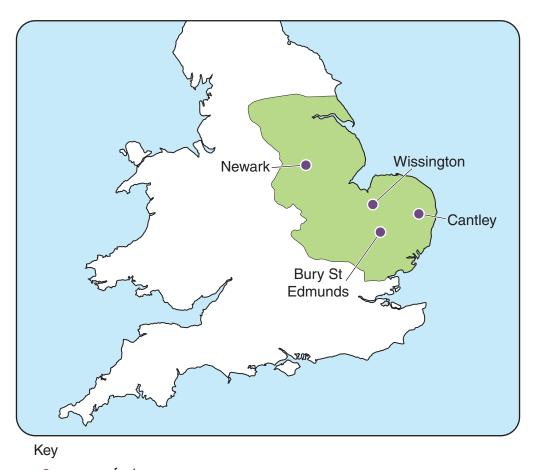


Fig. 6 Sugar beet growing area and sugar factories in eastern England

(For use with B563 Question 3 and A772 Question 2)



sugar factory

sugar beet growing area

seven tonnes of sugar beet are needed to make one tonne of sugar

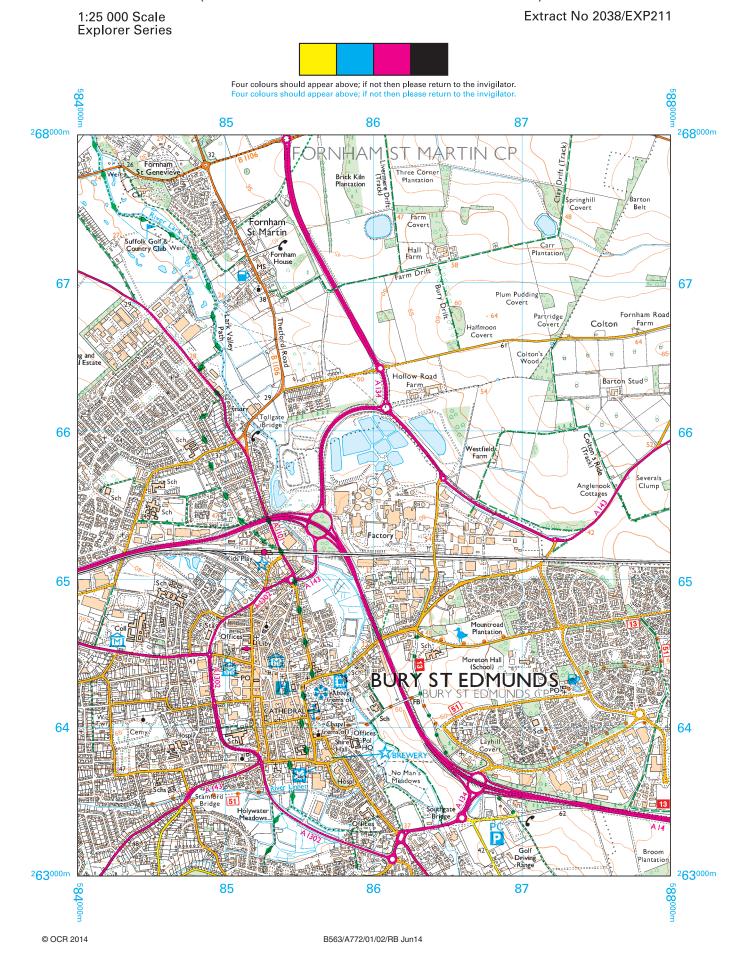
Fig. 7 A sugar factory at Bury St Edmunds

(For use with B563 Question 3 and A772 Question 2)

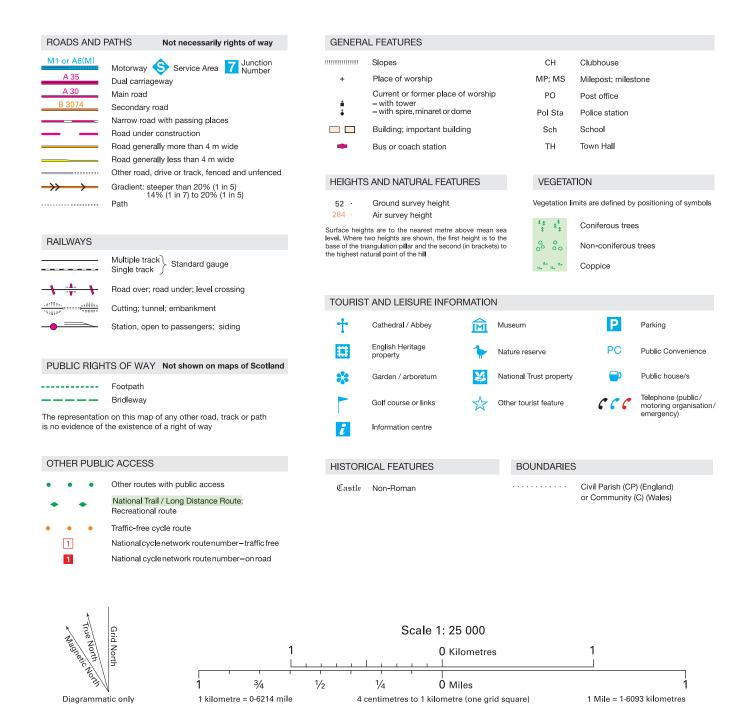


Fig. 8 OS map extract of area around the sugar factory at Bury St Edmunds

(For use with B563 Question 3 and A772 Question 2)





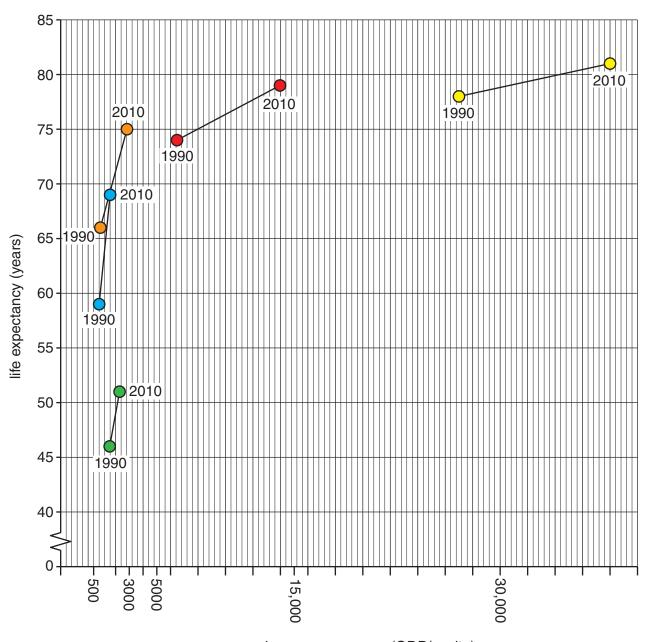


Extract produced by Ordnance Survey 2013. Licence: 100043707 © Crown copyright 2012. All rights reserved.

Ordnance Survey, OS, the OS Symbol and Explorer are registered trademarks of Ordnance Survey, the national mapping agency of Great Britain. Reproduction in whole or in part by any means is prohibited without the prior written permission of Ordnance Survey. For educational use only.

Fig. 9 Changes in life expectancy and average income per person for selected countries from 1990 to 2010.

(For use with B563 Question 3 and A772 Question 2)



average income per person (GDP/capita)

Key

- Bangladesh
- Canada
- Chile
- Nigeria
- Vietnam



Copyright Information

OCR is committed to seeking permission to reproduce all third-party content that it uses in its assessment materials. OCR has attempted to identify and contact all copyright holders whose work is used in this paper. To avoid the issue of disclosure of answer-related information to candidates, all copyright acknowledgements are reproduced in the OCR Copyright Acknowledgements Booklet. This is produced for each series of examinations and is freely available to download from our public website (www.ocr.org.uk) after the live examination series.

If OCR has unwittingly failed to correctly acknowledge or clear any third-party content in this assessment material, OCR will be happy to correct its mistake at the earliest possible opportunity.

For queries or further information please contact the Copyright Team, First Floor, 9 Hills Road, Cambridge CB2 1GE.

OCR is part of the Cambridge Assessment Group; Cambridge Assessment is the brand name of University of Cambridge Local Examinations Syndicate (UCLES), which is itself a department of the University of Cambridge.

© OCR 2014 B563/A772/01/02/RB Jun14