

Tuesday 19 May 2015 – Afternoon

GCSE GEOGRAPHY B

B561/01/02/RB Sustainable Decision Making Exercise (SDME) (Foundation and Higher Tier)

RESOURCE BOOKLET

Duration: 1 hour 30 minutes



INSTRUCTIONS TO CANDIDATES

• This Resource Booklet contains resources for B561/01 and B561/02. The questions tell you which resource(s) you need to use.

INFORMATION FOR CANDIDATES

- The following abbreviations may be used:
 - MEDC More Economically Developed Country
 - LEDC Less Economically Developed Country
 - EU European Union.
- This document consists of **12** pages. Any blank pages are indicated.

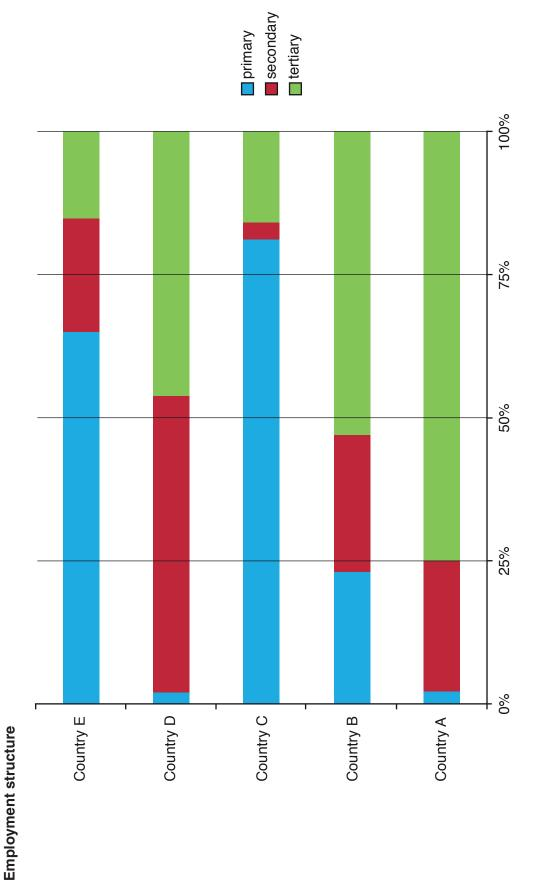
INSTRUCTION TO EXAMS OFFICER/INVIGILATOR

• Do not send this Resource Booklet for marking; it should be retained in the centre or recycled. Please contact OCR Copyright should you wish to re-use this document.

CONTENTS OF THE RESOURCE BOOKLET

- Resource 1 Employment structure
- Resource 2 Different types of economic activity across the globe
- Resource 3 Changing economic activity in Tyne & Wear, North East England (Foundation Tier only)
- Resource 4 Changing economic activity in Wales
- Resource 5 UK employment structure
- Resource 6 Matford Park business area
- Resource 7 Stakeholders affected by the development of Matford Park
- Resource 8 Map of Exeter and South Devon showing three sites for possible development
- Resource 9 Ware Barton development site, Kingsteignton
- Resource 10 Broadmeadow Industrial Estate, Teignmouth





Percentage of people employed in different sectors of the economy for 5 countries

3

Different types of economic activity across the globe

Fishing in the Ganges



Car manufacture in Beijing



Catering in New York

(Foundation Tier only)

Changing economic activity in Tyne & Wear, North East England



Launch of HMS Ark Royal, built in the Swan Hunter shipyard, Tyne & Wear, 1981



Leisure cruise on the River Tyne, 2013

Changing economic activity in Wales



Marine Colliery, Cwm, Ebbw Vale, South Wales, 1981

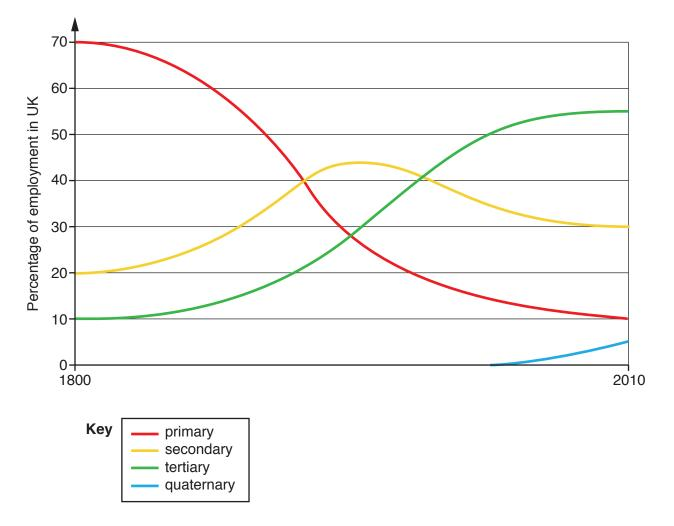
Year	Number employed
1945	124000
1975	33000
2011	less than 2000

Number of people employed in the mining industry in Wales



Construction of the Ebbw Vale Learning Zone, part of 'The Works', a new development also containing a leisure centre, offices and an arts centre, 2011

UK employment structure



Line graph to show the UK employment structure from 1800–2010

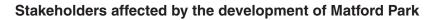
Matford Park business area



Matford Park on the edge of Exeter with an area for expansion (shown by a pink line)

MATFORD PARK FACTFILE

- Exeter is the regional centre with a university and major shops and businesses
- Matford Park has a wide range of businesses including:
 - car showrooms (BMW, Jaguar, Aston Martin, Mercedes, Ferrari, Volvo, Mini, Porsche, Land Rover, Citroën, Audi)
 - cash & carry (Makro, Best Way)
 - trade suppliers (Buildbase, Bradfords, City Plumbing)
 - distribution centres (CityLink, Calendar Club, Unichem)
 - industrial/engineering (Volvo Scania)
 - offices (Barratt Homes, Basepoint, Matford Court).







Ware Barton development site, Kingsteignton

Image removed due to third party restrictions

WARE BARTON FACTFILE

- Ware Barton is currently used for arable farming.
- Surrounding the A380 dual carriageway are other suggested sites for leisure and housing development.
- Other small industrial estates are situated about a kilometre to the west in Newton Abbot and Kingsteignton.
- There is no industrial development close to the site.
- The development was included in Teignbridge District Council's 2013–2033 proposals for the local economy.
- Plans include the building of industrial units, a park-and-ride and a small freight distribution centre.

Broadmeadow Industrial Estate, Teignmouth



Entrance to Broadmeadow from the A381

The centre of Broadmeadow Industrial Estate

BROADMEADOW FACTFILE

- Broadmeadow Industrial Estate is a business area on the western outskirts of Teignmouth.
- Teignmouth is a residential and seaside tourist town with central shopping and services.
- The A381 is used by heavy lorries going to the docks in Teignmouth.
- There is a shortage of modern industrial and commercial units close to Teignmouth.
- A Morrisons supermarket and fuel station opened at Broadmeadow in 2013.
- Businesses include: Travis Perkins building supplies, Teign MOT testing station, H&S machine & plant hire, Steve Dale builders, Hannon Young civil engineers, Broadmeadow Tyres, Wilson Services steel fabrication, Windows of Distinction, Gary Bennett motor body works and Morris & McGinn builders' merchants.



Copyright Information

OCR is committed to seeking permission to reproduce all third-party content that it uses in its assessment materials. OCR has attempted to identify and contact all copyright holders whose work is used in this paper. To avoid the issue of disclosure of answer-related information to candidates, all copyright acknowledgements are reproduced in the OCR Copyright Acknowledgements Booklet. This is produced for each series of examinations and is freely available to download from our public website (www.ocr.org.uk) after the live examination series.

If OCR has unwittingly failed to correctly acknowledge or clear any third-party content in this assessment material, OCR will be happy to correct its mistake at the earliest possible opportunity.

For queries or further information please contact the Copyright Team, First Floor, 9 Hills Road, Cambridge CB2 1GE.

OCR is part of the Cambridge Assessment Group; Cambridge Assessment is the brand name of University of Cambridge Local Examinations Syndicate (UCLES), which is itself a department of the University of Cambridge.