

General Certificate of Secondary Education 2012

Geography

Unit 2: Living in Our World

Higher Tier

[GGG22]

MONDAY 18 JUNE, MORNING



StudentBounty.com

TIME 1 hour 30 minutes.

INSTRUCTIONS TO CANDIDATES

Write your Centre Number and Candidate Number in the spaces provided at the top of this page. Write your answers in the spaces provided in this question paper. Answer **all** questions.

INFORMATION FOR CANDIDATES

The total mark for this paper is 100.

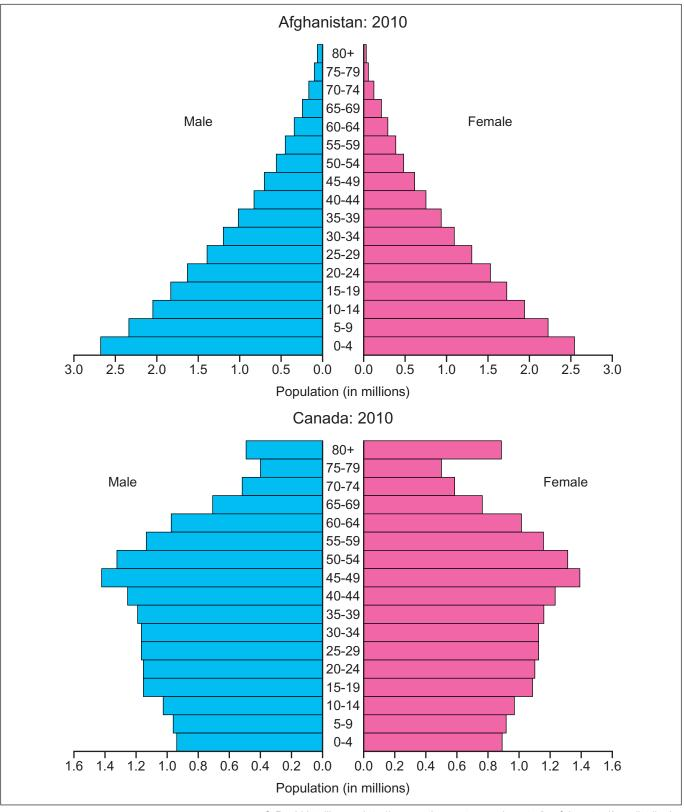
Figures in brackets printed down the right-hand side of pages indicate the marks awarded to each question or part question. Quality of written communication will be assessed in questions **1(b)**, **1(h)(ii)** and **2(c)(ii)**.



7320

	miner's only			
Question Number Marks				
1				
2				
3				
Total Marks				

1 (a) Study Fig. 1 which shows population pyramids. Answer the questions which follow.



© Rapid Intelligence http://www.nationmaster.com/country/in-afghanstan/Age-distribution http://www.nationmaster.com/country/ca-canada/Age-_distribution

Fig. 1

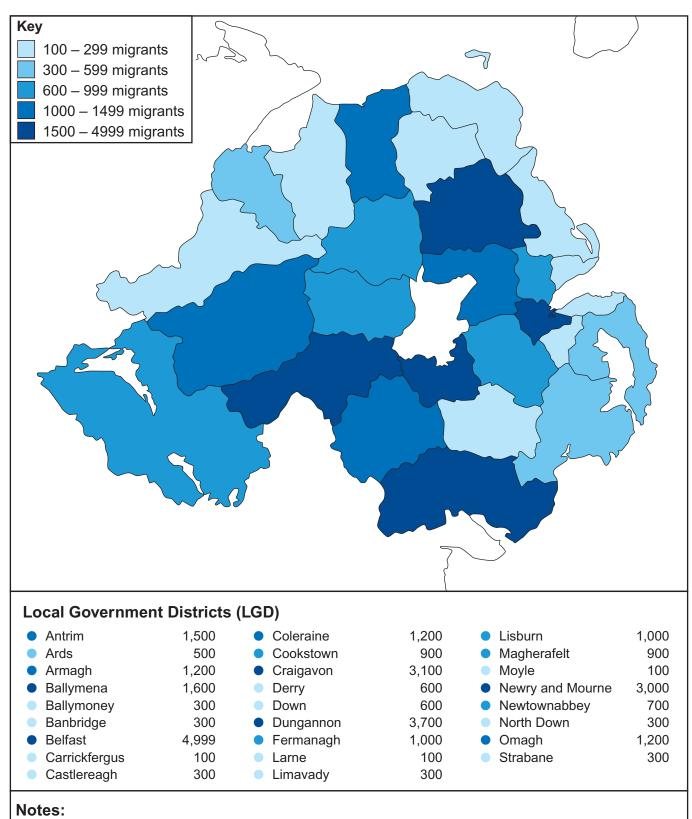
(i)	How many people a answer from the list	re aged 0–4 in Car below.	nada? Underline yo	ur	Examiner Only Marks Remark
	5.3 million	1.85 million	0.9 million	[1]	
(ii)	Describe two differe in Fig. 1 .	ences in the shapes	s of the population (oyramids	
				[4]	

Aged dependents are over 65 years old. Explain two problems of having a large aged dependency in a country.	Examiner Marks F
	_
	_
	_
	_
	_
	-
	_
	_
	_
Γ	6]
[0]

BLANK PAGE

(Questions continue overleaf)

(c) Study Fig. 2 which shows migrants from the A8 countries to Northern Ireland. Answer the questions which follow.

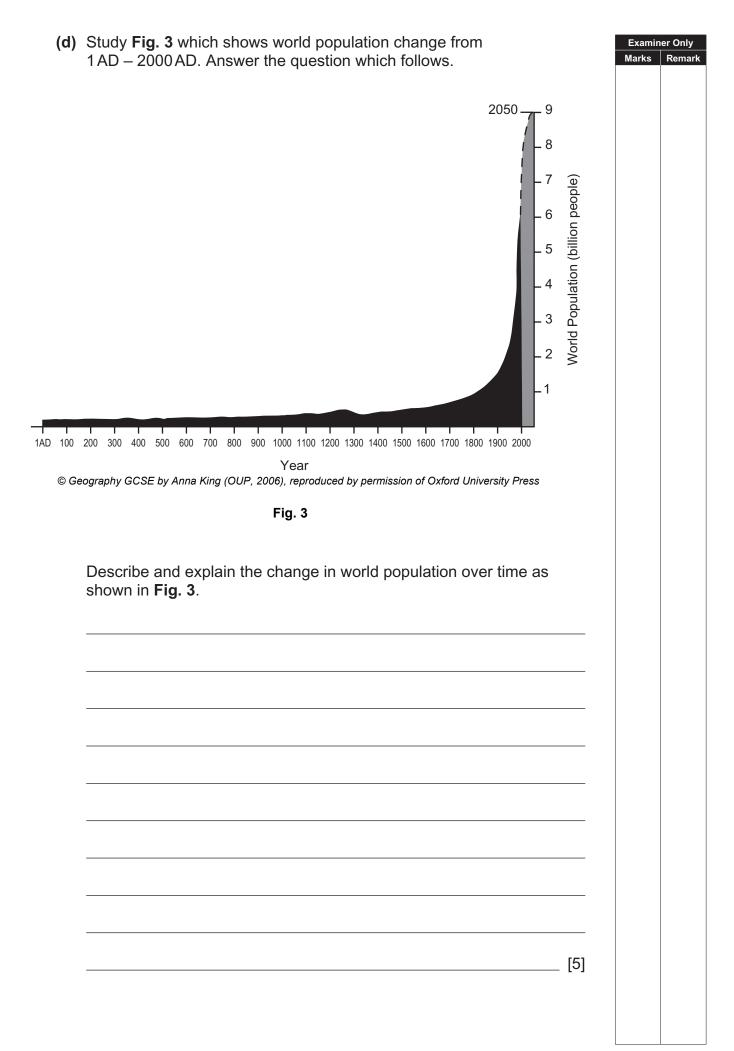


The term "A8 Countries" refers to the entry of eight Central and Eastern European countries to the European Union in May 2004.

The A8 countries are: Czech Republic, Estonia, Hungary, Latvia, Lithuania, Poland, Slovakia, Slovenia.

© Crown copyright

(i)	State the meaning of the term migration .	Examin Marks	er Only Remark
	[2]		
(ii)	Name the LGD area of Northern Ireland with the most migrants.		
	[1]		
(iii)	Name the type of mapping technique used to draw Fig. 2.		
	[1]		
(iv)	Explain one problem of displaying the migrants as a raw number in each local Government District.		
	[2]		
(v)	Suggest two impacts which international migration could have on an area.		
	[2]		
			l



point site.	Marks	Re
101		
[2]		
Explain why cities offer high order services.		
[4]		

Marks Remark questions below. Firth of Forth 1 Key A zone of shops and offices main road A zone with some older industry and terraced housing railway line A zone of housing built from Suburban the 1930s onwards residential Water/ A zone of mixed rural and urban estuary land uses has some urban sprawl Open fields with agricultural use Countryside Industry Source: examiner Fig. 4

(g) Study Fig. 4 which shows a land use map of Edinburgh. Answer the

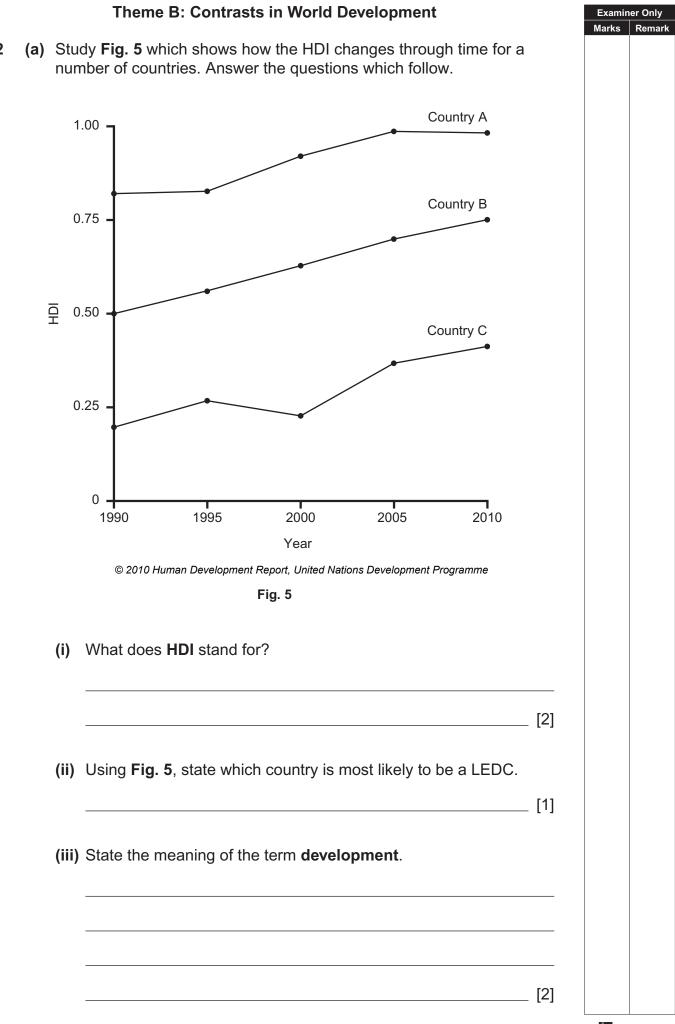
Examiner Only

(i) Complete the key to the land use sketch map of Edinburgh(Fig. 4) by adding the correct land use zone onto the key. Choose your answers from the list below.

Entertainment	CBD	Rural-urban fringe	Inner City	[3]

	(ii)	Using Fig. 4, describe the location of industry within Edinburgh	Examin Marks	er Only Remark
		[3]		
	(;;;;)	State the meaning of the term urban sprawl .		
	()	otate the meaning of the term urban sprawi .		
		[2]		
(b)	(i)	Urbanisation is an increase in the percentage of people living in		
(11)	(1)	urban areas. Explain two causes of urbanisation.		
		[4]		
		[.]		
			[Turi	n over

nable.		
	[8]	



2

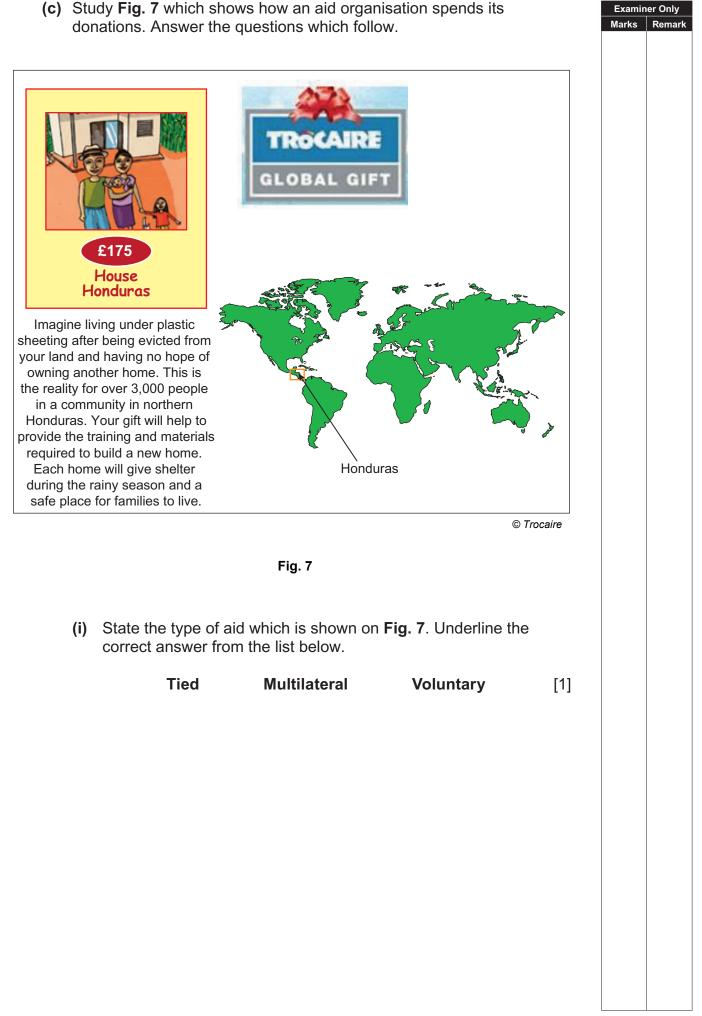
[Turn over

www.StudentBounty.com

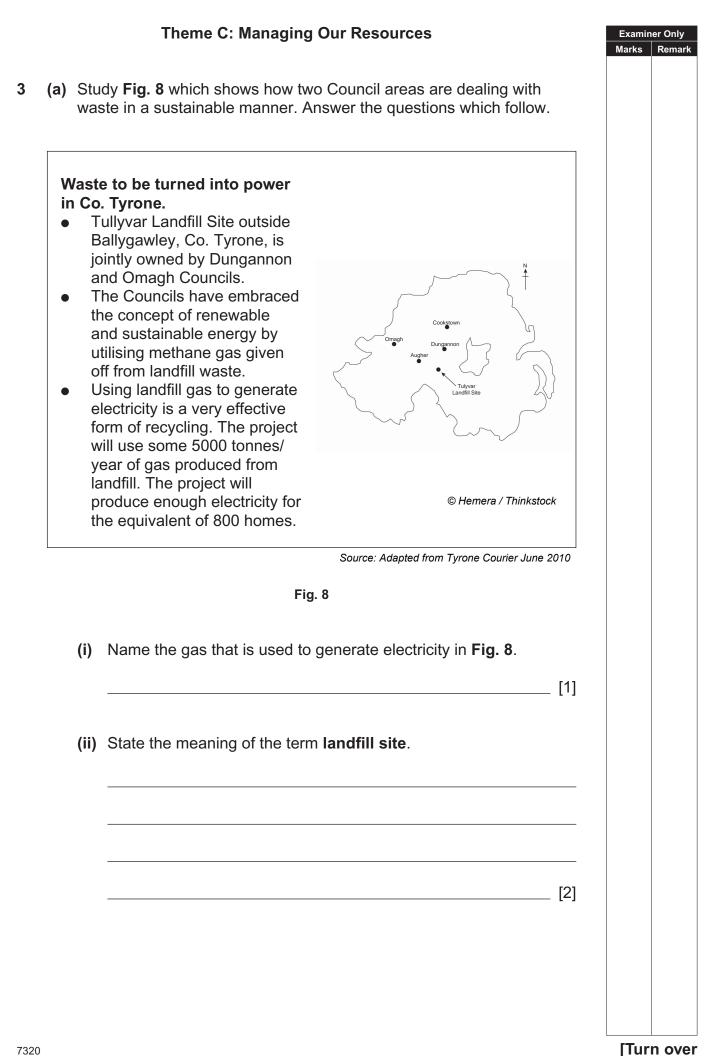
		[4]	

(b)	Study Fig. 6 which shows how the continent of Africa was once ruled by various countries in 1914. Answer the questions which follow.	Examine Marks	er Only Remark
	Fig. 6		
	(i) Name the country which once ruled Kenya.		
	[1]		
	(ii) State the number of Independent countries in Africa in 1914.		
	[1]		

		[6]	

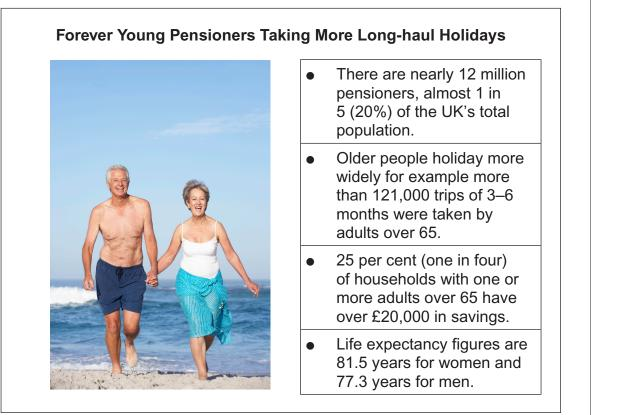


		_ [7]	



	(iii) Explain one health concern of a landfill site.		Examine	
			Marks	Remark
		[3]		
		[•]		
(b)	Explain why a range of sustainable waste management methods is required in a local government district you have studied.			
	required in a local government district you have studied.			
		[5]		
		[0]		

(c) Study Fig. 9 which shows an article about holidays taken by pensioners. Answer the questions which follow.





© Monkey Business / Thinkstock

(i) Using information given in **Fig. 9**, complete **Fig. 10** to show the percentage of pensioners in the UK. [2]

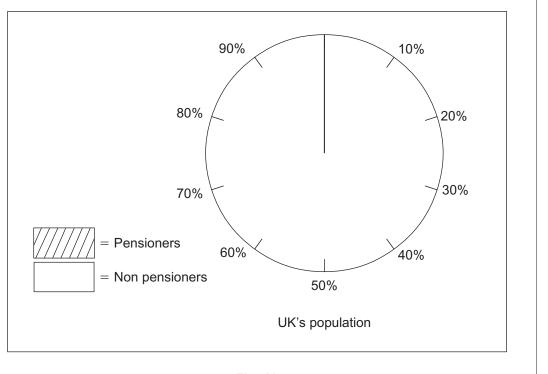


Fig. 10

[Turn over

Examiner Only Marks Remark

SINCe	he 1960s.				Marks I
				 _ [3]	
III) State 1	he meaning of t	the term ecoto	ourism.		
				_ [2]	

Evaluate the measures taken to manage traffic in a sustainable manner, using one case study of a city within the European Unio	Examiner Onl Marks Rema
(excluding the British Isles).	
	[7]
THIS IS THE END OF THE QUESTION PAPER	-
	-

Permission to reproduce all copyright material has been applied for. In some cases, efforts to contact copyright holders may have been unsuccessful and CCEA will be happy to rectify any omissions of acknowledgement in future if notified.

www.StudentBounty.com