GEOGRAPHY

(Three hours and a quarter)

(The first 15 minutes of the examination are for reading the paper only. *Candidates must NOT start writing during this time).*

'HENTBOUNTS, COM Answer Question 1 (compulsory) from Part I and any SEVEN questions from Part II. The intended marks for questions are given in brackets []. PART I- (Compulsory) (30 Marks) **Ouestion 1** i) Name **TWO** varieties of apples grown in Bhutan.

[1] (a) To what group of workforce does a person earning his living in a foreign (b) country fall? [1] ii) Mention **FOUR** factors that affect the location and growth of urban centers. [2] iii) Define Communication. [2] iv) What is meant by culture? [2] Write **TWO** ways to increase the life expectancy of people in Bhutan. v) [2] Using the information given below, calculate the intensity of cropping: [2] vi) Net Sown Area- 10ha Total/ Gross Cropped Area- 20ha vii) Write **FOUR** examples of cultural centers that attract a large number of tourists in Bhutan. [2] viii) Write **TWO** ways to improve road transportation in Bhutan. [2] Why does urbanization result in the growth of slums and squatter settlements? ix) Give TWO reasons. [2]

Industrialization leads to the economic development of a country. Justify the

This booklet contains 8 pages

[2]

__ ~ _ ~

x)

statement with TWO reasons.

[1]

TRUE or FALSE.

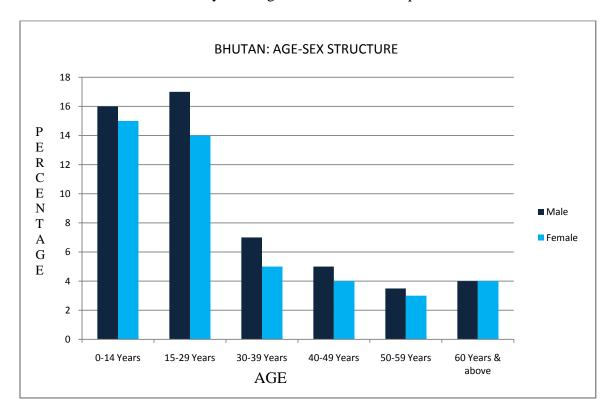
		Which one of the following is a Philately service provided by the Bhutan Post? A Fax mail.	\	
	b)	Which one of the following is a Philately service provided by the Bhutan Post?	2	
		A Fax mail.B Cargo Service.C Souvenir Sheet.D Express Mail Service.	1	
	c)	Write TWO examples of road under the Ministry of Agriculture.	[2]	
	d)	How does Environmental Impact Assessment contribute to sustainable development? Write THREE ways.	[3]	
	e)	The production of crops in Bhutan largely depends on the use of high yielding variety of seeds and the nutrient management method. Do you agree? Justify your answer with THREE reasons.	[3]	
Q	Question 4			
	a)	Define Urban Sprawl.	[1]	
	b)	Availability of labour is an important factor influencing the location of an industry. Justify the statement with TWO reasons.	[2]	
	c)	Write TWO advantages of renewable energy resources over non renewable energy resources.	[2]	
	d)	 Give a reason each for the following: (i) Minerals buried deep underground are not considered as resource. (ii) It is good to practice crop rotation. 	[2]	
	e)	One of the environmental concerns raised by the government is; the demand for livestock product leading to deterioration of grazing pastures in future. If you are a farmer, what steps would you take, to curb the above problem? Suggest THREE ways.	[3]	
Question 5				
	a)	Write another name for dispersed settlement.	[1]	
	b)	Name the place and the Dzongkhag where Bhutan Agro Industry and Bhutan Fruit Products Pvt. Ltd are located.	[2]	
	c)	Define Urban Road.	[2]	
	d)	List TWO significances of Local Urgent Mail Service of the Bhutan Post.	[2]	

Student Bounty.com Supposing yourself as a Dairy Development Officer, suggest THREE ways improve dairy production in Bhutan.

Question 6

e)

- a) Name the oldest bank in Bhutan. Which year was it established? [2]
- b) Define conventional and non conventional sources of energy. [2]
- c) Explain the importance of obtaining flying rights for air transport. [2]
- d) The graph below represents the age-sex structure of population of Bhutan as per the PHCB-2005. Study the diagram and answer the questions that follow:



- i) What are the **TWO** most striking features of age composition of Bhutan? [2]
- This type of age composition will have negative implications on our economy. Do you agree? Give TWO justifications to support your answer. [2]

Question 7

Student Bounts, com Name the most popular rope way in Bhutan. In which Dzongkhag is it located? a) List **TWO** features of Semi-nomadic settlement. b) Write any **TWO** functions of the Royal Monetary Authority of Bhutan. c) Is radio a better means of mass communication than News paper? Justify d) your answer with FOUR reasons. [4] **Question 8** a) In which year was Kuensel launched as a national newspaper? [1] b) Write **TWO** examples of financial services provided by Bhutan Post. [1] c) Tabulate **THREE** differences between natural growth of population and positive growth of population. [3] d) Why is Bhutan considered as one of the ecological wonders of the world? Give TWO reasons. [3] The formation of nucleated settlement depends more on availability of resources e) than the social factors. Do you agree? Give TWO reasons to support your answer. [2] **Question 9** a) Name the declaration of 1990 which articulated the approach to sustainable development. [1] b) Paro has grown into an urban center in the past few years. Justify the statement with **TWO** points. [2] [2] c) Write **TWO** advantages and **TWO** disadvantages of ropeways in Bhutan. d) The total population of Bhutan in 2005 was 634982. At the growth rate of 1.3% per annum, what would have been the population of Bhutan in 2006? [3] Hydro power is one of the largest revenue generators in Bhutan. e) Suggest TWO ways to enhance the development of hydro power sector on a sustainable basis to maintain its continued contribution to the government's revenue. [2]

~ ~

- Define fecundity. a)
- Student Bounty.com Distinguish between rural settlement and urban settlement in terms of size and b) density of population.

The development of industrial and mining sector cannot be achieved without c) defying the concept of sustainable development. Do you agree? Give TWO justifications to support your answer.

[4]

d) Shortage of teaching professionals in Bhutan is still a concern. Suggest **THREE** ways to address this problem.

[3]

Question 11

On the outline map of Bhutan provided, mark the following as instructed:

a) Shade and name the Dzongkhag where Jigmeling Industrial Estate is proposed. [1]

[1]

Write 'CC' over major coal producing company of Bhutan. b)

[1]

Shade and name Wangchuck Centennial Park. c)

Mark 'JBC' over the National Jersey Breeding Centre of Bhutan. d)

[1]

Name and mark with bold line, two Dzongkhags connected with the nation's e) first national highway.

[1]

f) Name and mark 'NS' over the eastern Dzongkhag where nucleated settlement is

[1]

Write 'BM' over a place in southern Bhutan, where B-mobile started its service g) in 2004.

[1]

Write 'LP' over an urban center with the largest population. h)

[1]

i) Mark the places with dotted arrow through which the snowmen trek passes. [1]

j) Name and mark 'BA' over a Dzongkhag where Batpalathang Airport is situated.

[1]

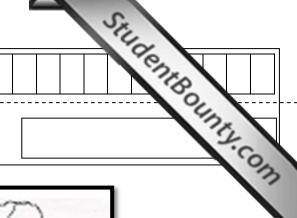
Important instruction: Remove the map from the question booklet and attach it with your answer script.

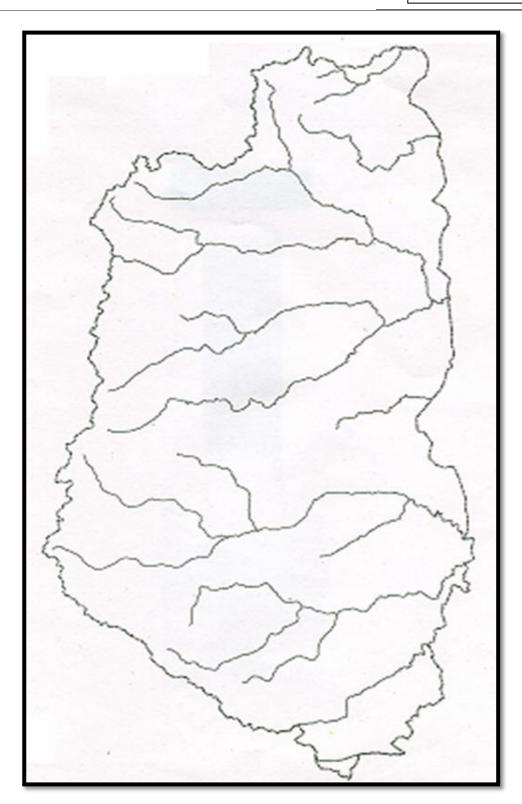
__ ~ _ ~

BHSEC/06/2013 TO BE USED WITH Q No.11 INDEX NO:

GEOGRAPHY BHSEC 2013 MAP OF BHUTAN

FOR OFFICIAL USE ONLY - ALTERNATIVE No:





SHILDENH BOUNTS, COM
