

GCE AS/A level

1201/01

GEOGRAPHY – G1 Changing Physical Environments

A.M. TUESDAY, 14 January 2014 1 hour 30 minutes

ADDITIONAL MATERIALS

In addition to this examination paper, you will need **one** 12 page answer book.

INSTRUCTIONS TO CANDIDATES

Use black ink or black ball-point pen.

Answer all questions.

Write your answers in the separate answer book provided.

Write your name, centre number and candidate number in the spaces at the top of the answer book.

INFORMATION FOR CANDIDATES

Each question carries **25** marks.

The number of marks is given in brackets at the end of each question or part-question.

You are reminded that assessment will take into account the quality of written communication used in your answers.

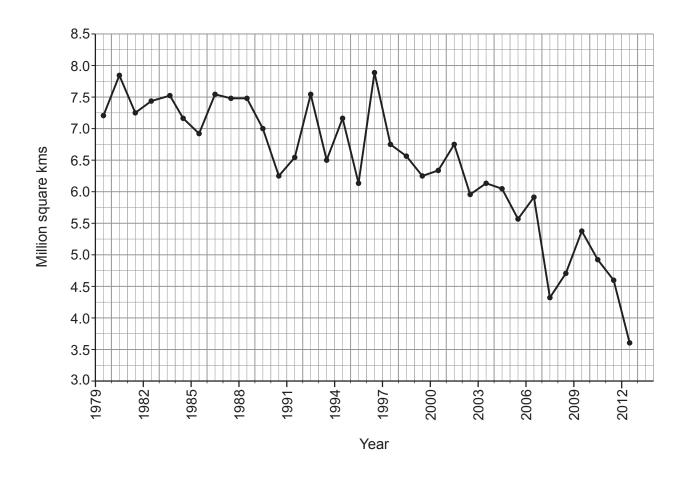
THIS PAPER REQUIRES THAT YOU MAKE THE FULLEST POSSIBLE USE OF APPROPRIATE EXAMPLES IN SUPPORT OF YOUR ANSWERS. SKETCH-MAPS AND DIAGRAMS SHOULD BE INCLUDED WHERE RELEVANT.

G1 – CHANGING PHYSICAL ENVIRONMENTS

Answer all questions.

Make the fullest possible use of examples in support of your answers.

Figure 1: Extent of Arctic sea ice in September, 1979–2012



Source: adapted from US National Snow and Ice Data Center

3

1.	(a)	Use Figure 1 to describe changes in the extent of Arctic sea ice.	[5]
	(b)	Describe and explain the effect(s) of climate change on one or more biomes.	[10]
	(c)	Outline the strategies that governments can use to address climate change.	[10]

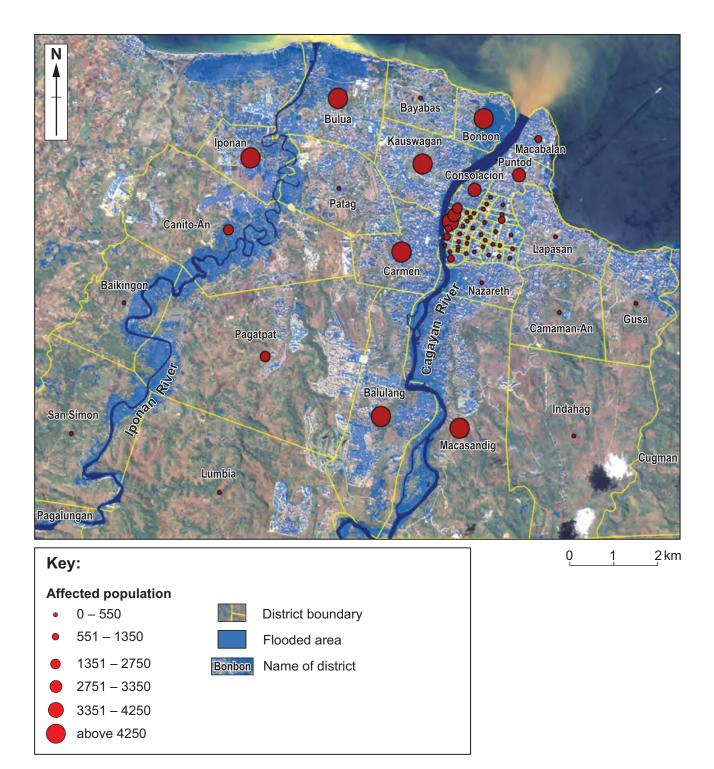


Figure 2: Flooded area and affected population, Cagayan de Oro city, Philippines, December 2011

Source: adapted from www.disasterscharter.org

- **2.** *(a)* Use **Figure 2** to describe both the location and number of people affected by flooding. [5]
 - (b) Describe and explain the characteristics of **one or more** river regimes. [10]
 - (c) Outline the effectiveness of management strategies used to overcome the impacts of either river flooding or one tectonic hazard. [10]

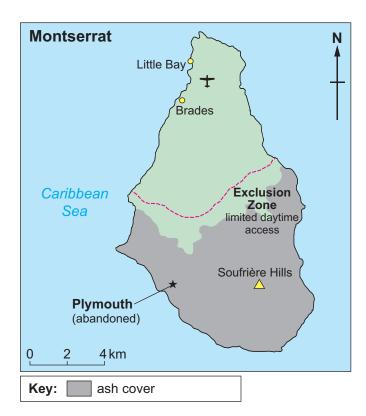
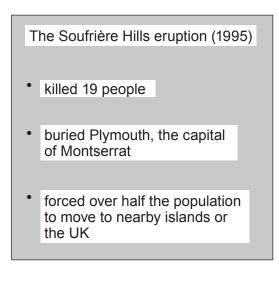
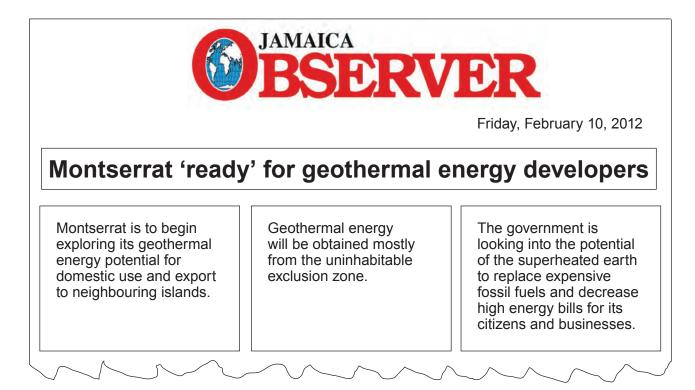


Figure 3: Perceptions of tectonic hazards, Montserrat





Source: adapted from www.jamaicaobserver.com

- 7
- 3. (a) Use Figure 3 to describe how different groups perceive tectonic hazards. [7]
 - (b) Describe some strengths and weaknesses of using secondary sources of information in physical geography.
 [8]
 - (c) Outline the importance of planning in your investigation into a changing physical environment.
 You should state clearly the question that you have investigated. [10]

END OF PAPER