

GCE AS/A level

1201/01

GEOGRAPHY – G1 Changing Physical Environments

P.M. MONDAY, 12 May 2014

1 hour 30 minutes

Suitable for Modified Language Candidates

ADDITIONAL MATERIALS

In addition to this examination paper, you will need **one** 12 page answer book.

INSTRUCTIONS TO CANDIDATES

Use black ink or black ball-point pen.

Answer all questions.

Write your answers in the separate answer book provided.

Write your name, centre number and candidate number in the spaces at the top of the answer book.

INFORMATION FOR CANDIDATES

Each question carries 25 marks.

The number of marks is given in brackets at the end of each question or part-question.

You are reminded that assessment will take into account the quality of written communication used in your answers.

THIS PAPER REQUIRES THAT YOU MAKE THE FULLEST POSSIBLE USE OF APPROPRIATE EXAMPLES IN SUPPORT OF YOUR ANSWERS. SKETCH-MAPS AND DIAGRAMS SHOULD BE INCLUDED WHERE RELEVANT.

G1 – CHANGING PHYSICAL ENVIRONMENTS

Answer all questions.

Make the fullest possible use of examples in support of your answers.

Figure 1: Distribution of dzuds in Mongolia

A dzud is an extreme weather event where summer drought is followed by a severe winter.

Figure 1a: Frequency of dzuds 1961-1990

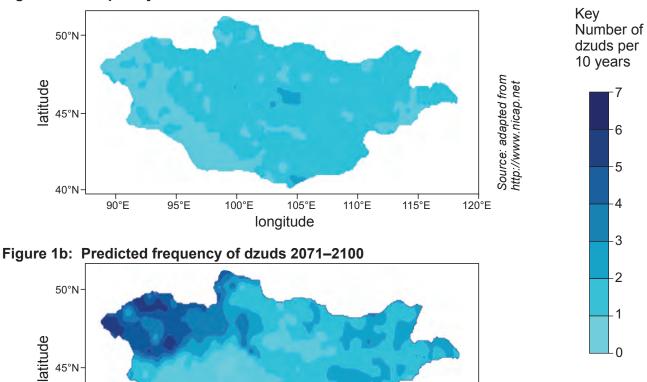


Figure 1c: Topography of Mongolia

90°E

95°E

100°E

105°E

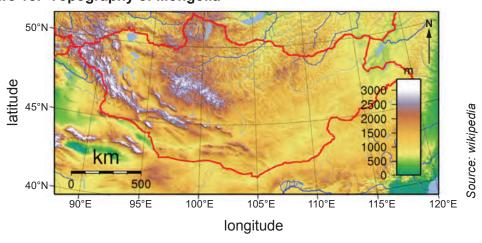
Iongitude

110°E

115°E

120°E

40°N



© WJEC CBAC Ltd.

1201 010003

© WJEC CBAC Ltd. (1201-01) Turn over.

Figure 2: Deaths from earthquakes related to development level and mean magnitude, 1980-2009

Development level	Earthquakes that resulted in no deaths	Earthquakes that resulted in 1–9 deaths	Earthquakes that resulted in 10–100 deaths	Earthquakes that resulted in over 100 deaths	
% that occurred in Low Income Countries (LIC)	6.5%	10.1%	9.7%	14.8%	
% that occurred in Middle Income Countries (MIC)	70.6%	73.6%	77.1%	76.2%	
% that occurred in High Income Countries (HIC)	22.9%	16.3%	13.2%	9.0%	
Mean magnitude (Richter Scale)	5.9	6.3	6.2	6.7	

2. (a)		Use Figure 2 to describe variations in deaths from earthquakes.	[5]
	(b)	Compare local and regional impacts of one or more tectonic events.	[10]
	(c)	Outline two strategies used to manage either tectonic or flood hazards.	[10]

© WJEC CBAC Ltd. (1201-01) Turn over.

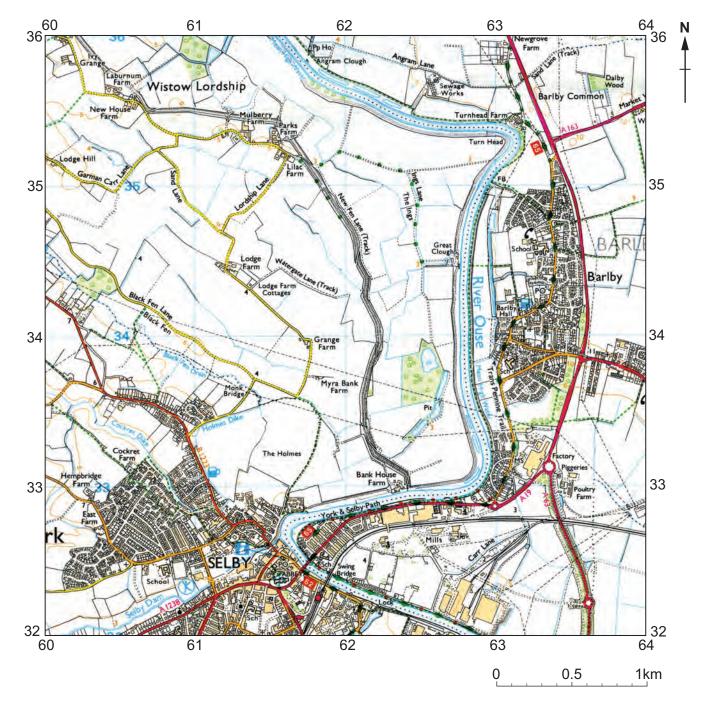


Figure 3: 1:25000 extract of part of the valley of the River Ouse, North Yorkshire

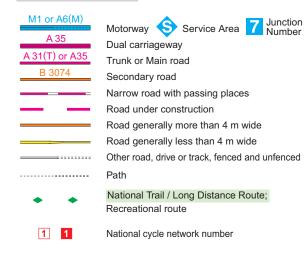
- **3.** (a) Use evidence from **Figure 3** to describe **three** potential (possible) economic impacts of the River Ouse flooding. [7]
 - (b) Outline how Ordnance Survey maps can be used in an investigation into changing physical environments. [8]
 - (c) Evaluate the main conclusions of an investigation into a changing physical environment that you have completed. [10]

You should state clearly the question that you have investigated.



Explorer[™] series (1:25 000 scale) Selected Explorer Map symbols

ROADS AND PATHS



SELECTED TOURIST FEATURES



Camp site



Caravan site



Camping and caravan site



Recreation / leisure / sports centre



Golf course or links



Theme / pleasure park



Preserved railway



Public house/s



52 ·

Other tourist feature


PUBLIC RIGHTS OF WAY



HEIGHT, GENERAL FEATURES AND VEGETATION

Ground survey height

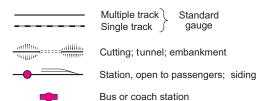






Flood embankment

TRANSPORT FEATURES



END OF PAPER