

GCE AS/A level

1202/01

GEOGRAPHY G2 CHANGING HUMAN ENVIRONMENTS

P.M. TUESDAY, 24 May 2011 $1\frac{1}{2}$ hours

ADDITIONAL MATERIALS

In addition to this examination paper you will need **one** 12 page answer booklet.

INSTRUCTIONS TO CANDIDATES

Use black ink or black ball-point pen.

Answer all questions.

Write your answers in the separate answer book provided.

Write your name, centre number and candidate number in the spaces at the top of the answer book.

INFORMATION FOR CANDIDATES

Each question carries 25 marks.

The number of marks is given in brackets at the end of each question or part-question.

You are reminded of the need for good English and orderly, clear presentation in your answers. Assessment will take into account the quality of written communication used in your answers.

THIS PAPER REQUIRES THAT YOU MAKE THE FULLEST POSSIBLE USE OF APPROPRIATE EXAMPLES IN SUPPORT OF YOUR ANSWERS. SKETCH-MAPS AND DIAGRAMS SHOULD BE INCLUDED WHERE RELEVANT.

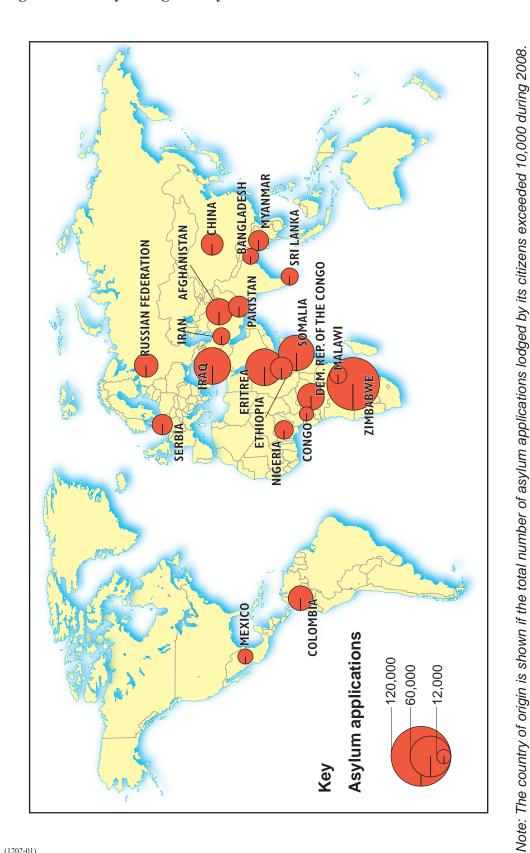
Source: http://www.unhcr.org

G2 - CHANGING HUMAN ENVIRONMENTS

Answer all questions.

Make the fullest possible use of examples in support of your answers.

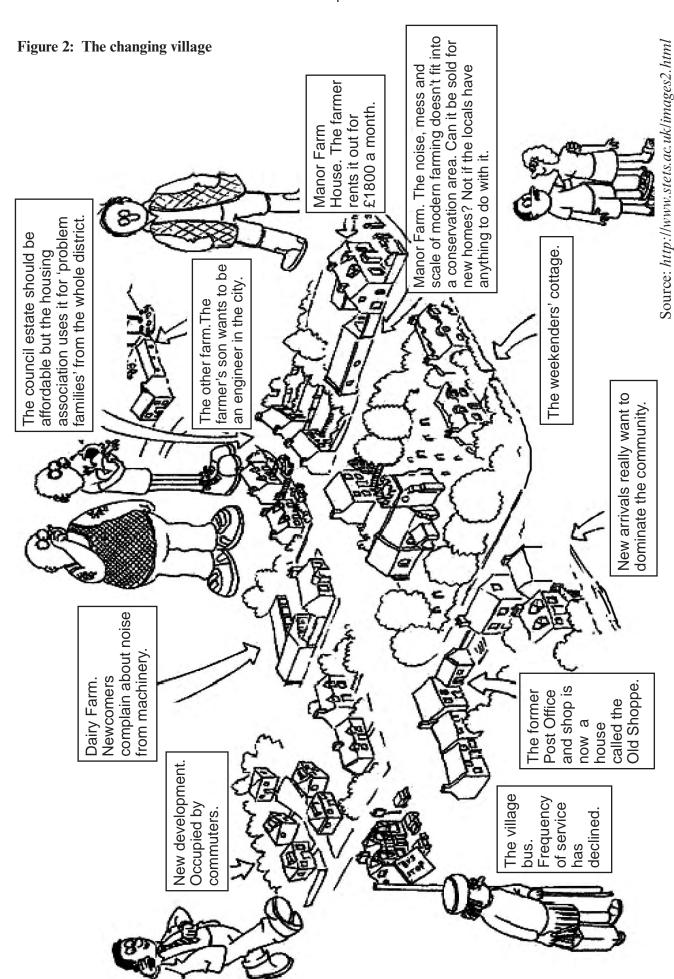
Figure 1: Country of origin of asylum seekers in 2008



- **1.** (a) Use information from **Figure 1** to describe the global pattern of the origins of asylum seekers. [5]
 - (b) Explain why refugees and asylum seekers enter countries with developed economies. [10]
 - (c) Describe and explain why countries have different gender structures. [10]

1202

(1202-01) **Turn over.**



2. (a) Use information from **Figure 2** to describe how rural settlements are changing. [5]

(b) Evaluate the impact of changes in the rural-urban fringe. [10]

(c) Describe and explain one or more of the issues facing **either** the CBD **or** the inner city.

(1202-01) **Turn over.**

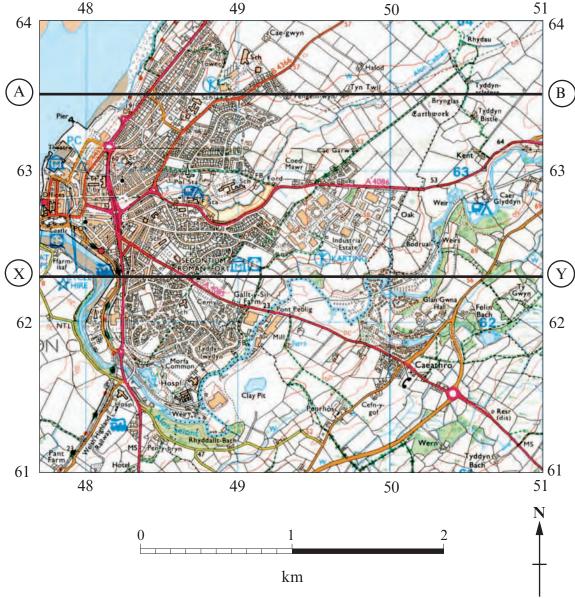


Figure 3: 1:25 000 Ordnance Survey map extract

Reproduced by permission of Ordnance Survey on behalf of HMSO © Crown Copyright. All rights reserved. Licence number 100020034

- 3. (a) Describe land use changes from west to east along the transect belt ABXY shown in Figure 3. [7]
 - (b) Identify one or more sources of information, other than 1:25 000 Ordnance Survey maps, that could be used to study land use. Give reasons for your choice(s). [8]
 - (c) Evaluate methods used to present information in your investigation into a changing human environment. [10]

Explorer™ series (1:25 000 scale)

Explorer Map symbols

