

ADVANCED SUBSIDIARY GCE GEOGRAPHY Managing Physical Environments

## INSERT

F761/I

Tuesday 19 May 2009 Afternoon

Duration: 1 hour 30 minutes



• Do not hand in this Insert at the end of the examination. It is not required by the Examiner.

## **INFORMATION FOR CANDIDATES**

This document consists of **4** pages. Any blank pages are indicated.



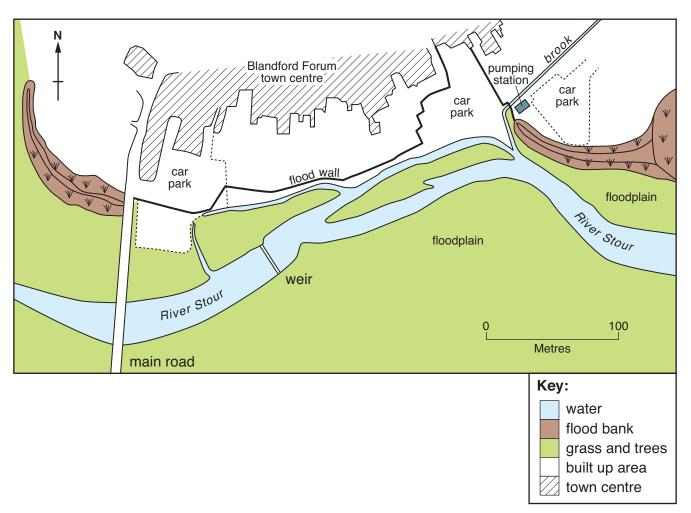


Fig. 1 The flood management scheme at Blandford Forum, Dorset





Fig. 2 A stretch of coastline at Teignmouth, Devon

3

© OCR 2009





## **Copyright Information**

OCR is committed to seeking permission to reproduce all third-party content that it uses in its assessment materials. OCR has attempted to identify and contact all copyright holders whose work is used in this paper. To avoid the issue of disclosure of answer-related information to candidates, all copyright acknowledgements are reproduced in the OCR Copyright Acknowledgements Booklet. This is produced for each series of examinations, is given to all schools that receive assessment material and is freely available to download from our public website (www.ocr.org.uk) after the live examination series.

If OCR has unwittingly failed to correctly acknowledge or clear any third-party content in this assessment material, OCR will be happy to correct its mistake at the earliest possible opportunity.

For queries or further information please contact the Copyright Team, First Floor, 9 Hills Road, Cambridge CB2 1PB.

OCR is part of the Cambridge Assessment Group; Cambridge Assessment is the brand name of University of Cambridge Local Examinations Syndicate (UCLES), which is itself a department of the University of Cambridge.