

## **Cambridge International Examinations**

Cambridge International Advanced Subsidiary and Advanced Level

GEOGRAPHY 9696/23

Paper 2 Advanced Physical Options


October/November 2014

**INSERT** 

1 hour 30 minutes

### **READ THESE INSTRUCTIONS FIRST**

This Insert contains all the Figures and the Photograph referred to in the questions.

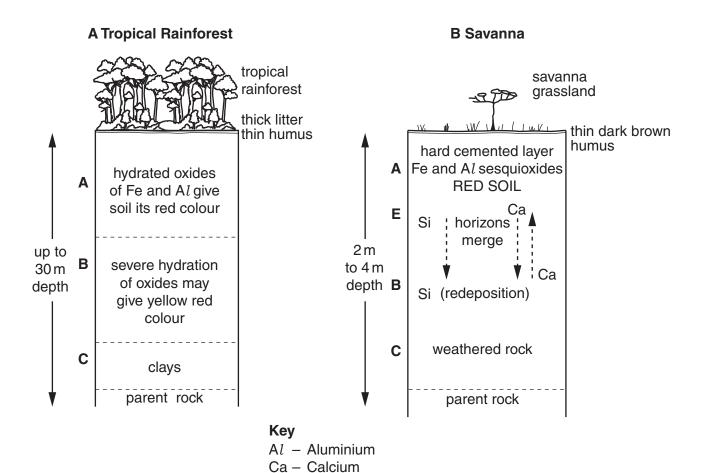


**CAMBRIDGE** 

International Examinations

## Fig. 1 for Question 1

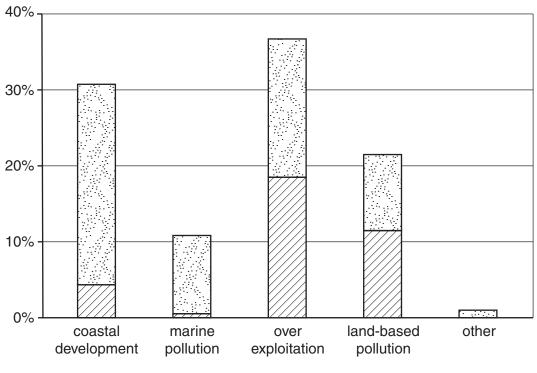
## **Outline soil profiles**



Fe – Iron Si – Silica

Fig. 2 for Question 4

# Percentage of coral reefs threatened by changes to the conditions necessary for coral growth





Photograph A for Question 6

Satellite image of a tropical storm, 'hurricane Ivan'


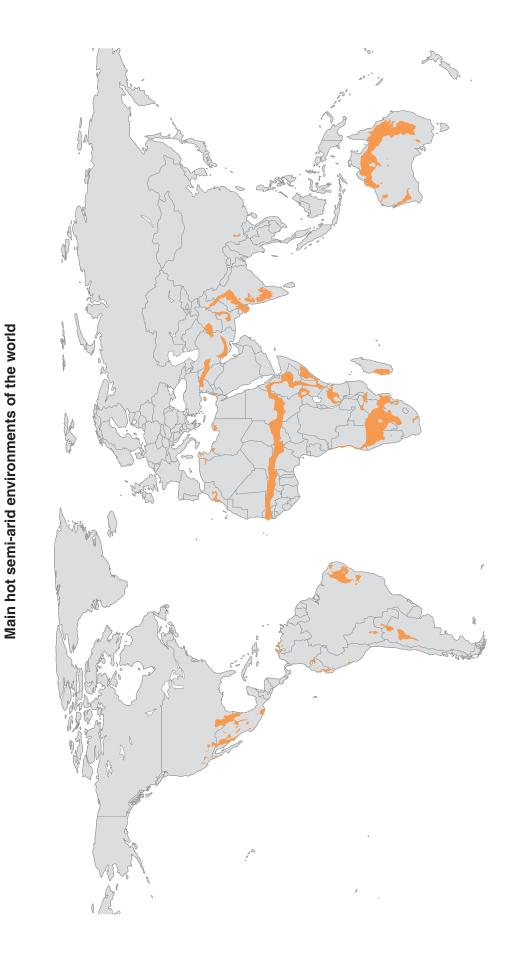


Fig. 3 for Question 7



# **BLANK PAGE**

# **BLANK PAGE**

### **BLANK PAGE**

### Copyright Acknowledgements:

Question 6 Photograph A © http://environment.nationalgeographic.com/environment/natural-disasters/hurricane-profile/

Question 7 Fig. 3 © M.C. Peel, B.L. Finlayson & T. A. McMahon; Koppen\_World\_Map\_Hi-Res.png.

Permission to reproduce items where third-party owned material protected by copyright is included has been sought and cleared where possible. Every reasonable effort has been made by the publisher (UCLES) to trace copyright holders, but if any items requiring clearance have unwittingly been included, the publisher will be pleased to make amends at the earliest possible opportunity.

Cambridge International Examinations is part of the Cambridge Assessment Group. Cambridge Assessment is the brand name of University of Cambridge Local Examinations Syndicate (UCLES), which is itself a department of the University of Cambridge.