



Cambridge International Examinations

Cambridge International Advanced Subsidiary and Advanced Level

GEOGRAPHY 9696/12

Paper 1 Core Geography May/June 2015

INSERT

3 hours

READ THESE INSTRUCTIONS FIRST

This Insert contains all the Figures and Photographs referred to in the questions.



Photograph A for Question 1

A river channel




Fig. 1A for Question 2

The proportions of greenhouse gases in the atmosphere that result from human activities

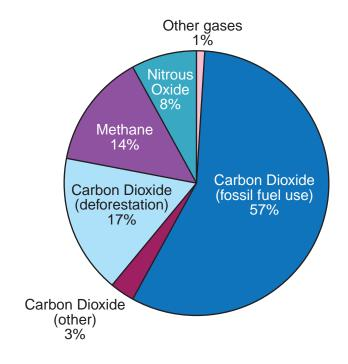


Fig. 1B for Question 2

The proportions of different human activities that produce greenhouse gases

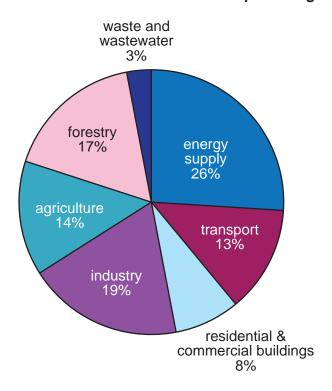


Fig. 2 for Question 3

A boundary between two tectonic plates

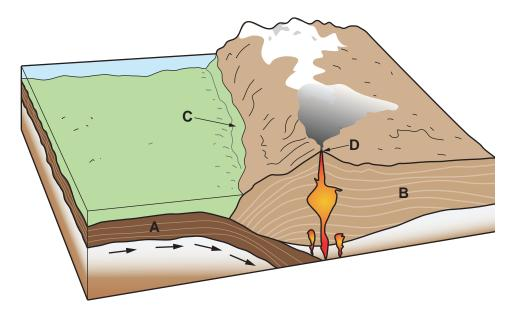
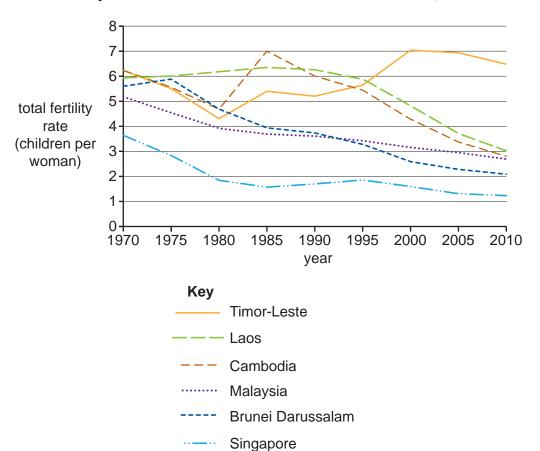


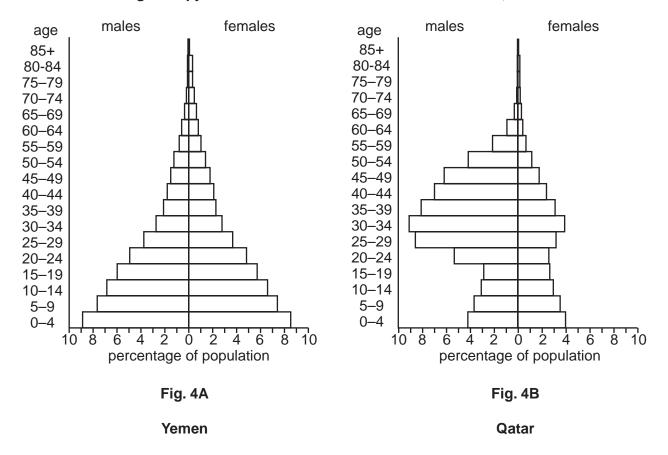
Fig. 3 for Question 4

Total fertility rates for selected countries in South-east Asia, 1970–2010



Figs 4A and 4B for Question 5

Age/sex pyramids for two countries in the Middle East, 2007



Photograph B for Question 6

Urban renewal in London Docklands, UK, 2007



BLANK PAGE

Permission to reproduce items where third-party owned material protected by copyright is included has been sought and cleared where possible. Every reasonable effort has been made by the publisher (UCLES) to trace copyright holders, but if any items requiring clearance have unwittingly been included, the publisher will be pleased to make amends at the earliest possible opportunity.

To avoid the issue of disclosure of answer-related information to candidates, all copyright acknowledgements are reproduced online in the Cambridge International Examinations Copyright Acknowledgements Booklet. This is produced for each series of examinations and is freely available to download at www.cie.org.uk after the live examination series.

Cambridge International Examinations is part of the Cambridge Assessment Group. Cambridge Assessment is the brand name of University of Cambridge Local Examinations Syndicate (UCLES), which is itself a department of the University of Cambridge.