

UNIVERSITY OF CAMBRIDGE INTERNATIONAL EXAMINATIONS General Certificate of Education Advanced Subsidiary Level and Advanced Level

GEOGRAPHY

Paper 3 Advanced Human Options INSERT

9696/32 October/November 2013

1 hour 30 minutes

READ THESE INSTRUCTIONS FIRST

This Insert contains the Table, Photograph and Figures referred to in the questions.

This document consists of 4 printed pages.



Table 1 for Question 1

agricultural system	herd growth rate (%)	average meat production (kg/animal)	average milk production (kg/animal)
pastoral in arid/semi-arid areas	0.1	11.8	41.1
mixed in sub-humid areas	3.0	12.1	26.6
mixed in humid areas	3.3	12.6	25.5
mixed in highland areas	0.2	6.8	24.8
small scale dairy	1.7	18.3	599.8

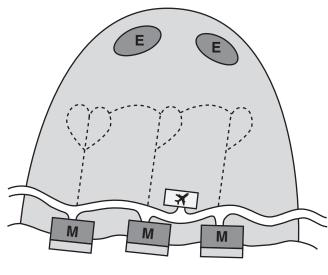
Estimated annual production from cattle in selected types of agriculture in sub-Saharan Africa, 2006

Photograph A for Question 4

Construction of oil pipeline, Ecuador, South America, 2003



Fig. 1 for Question 6

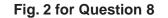


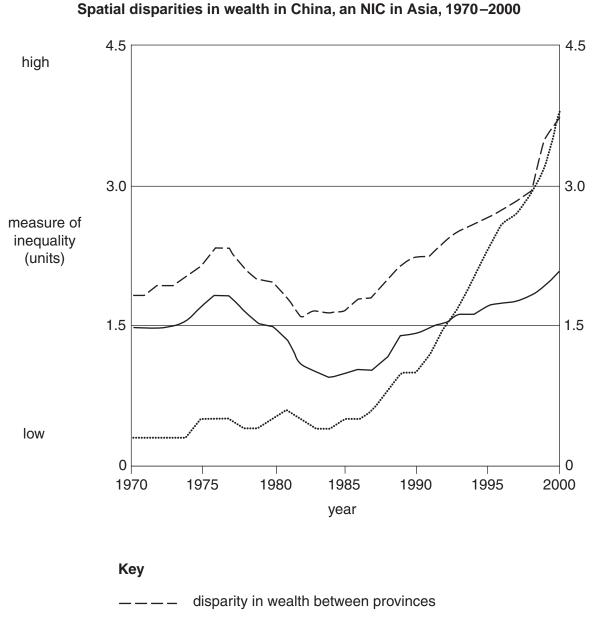
A model of integrated tourism development in an LEDC



Key

×	international airport
	coastal highway
	corridors of low density 'alternative' tourism
Е	ecotourism in remote areas
М	mass tourism in resort enclaves





- inland-coastal disparity in wealth

Permission to reproduce items where third-party owned material protected by copyright is included has been sought and cleared where possible. Every reasonable effort has been made by the publisher (UCLES) to trace copyright holders, but if any items requiring clearance have unwittingly been included, the publisher will be pleased to make amends at the earliest possible opportunity.

University of Cambridge International Examinations is part of the Cambridge Assessment Group. Cambridge Assessment is the brand name of University of Cambridge Local Examinations Syndicate (UCLES), which is itself a department of the University of Cambridge.