

UNIVERSITY OF CAMBRIDGE INTERNATIONAL EXAMINATIONS General Certificate of Education Advanced Subsidiary Level and Advanced Level

nced Level

GEOGRAPHY 9696/13

Paper 1 Core Geography May/June 2013

INSERT

3 hours

READ THESE INSTRUCTIONS FIRST

This Insert contains all the Figures and the Table referred to in the questions.

Figs. 1A and 1B for Question 1

Fig. 1A shows a rainfall event and storm hydrographs for two river catchments, the River Wye and River Severn. Fig. 1B shows the land-use of the two river catchments.

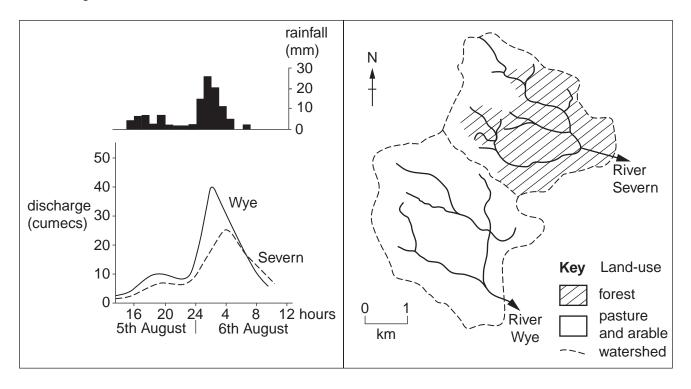


Fig. 1A Fig. 1B

Fig. 2 for Question 2

Isotherms for Dublin, an urban area in Ireland, on a day in November at 10.00pm (22.00 hours)

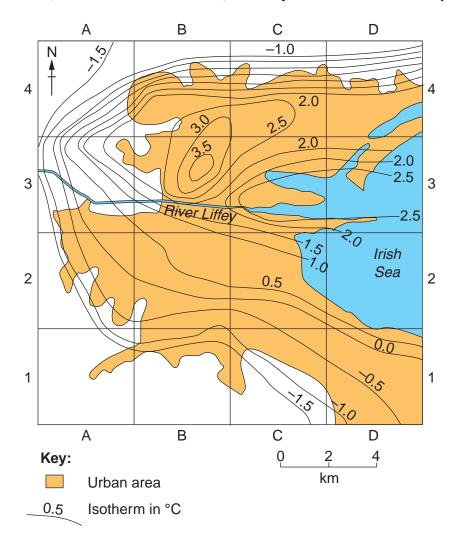


Fig. 3 for Question 3

Some features of mass movement

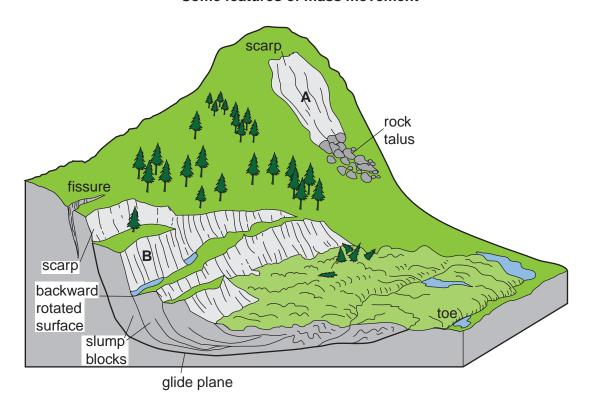


Fig. 4 for Question 4

Life expectancy and Gross National Income (GNI) per person for selected countries in 2011

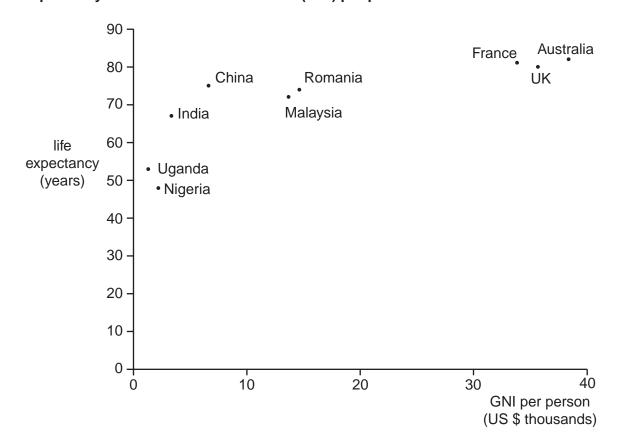


Fig. 5 for Question 5

Changes in where a person lived in a MEDC city as he got older

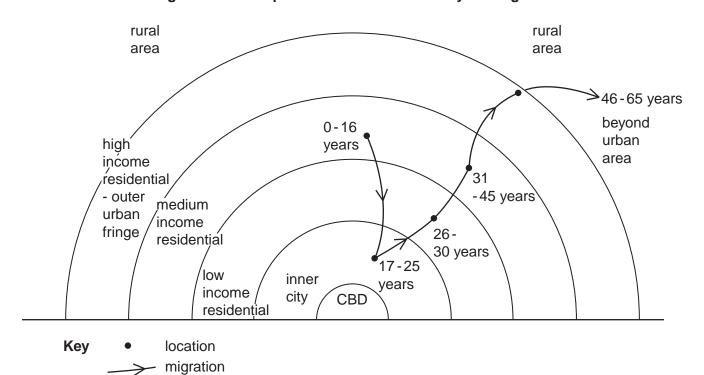


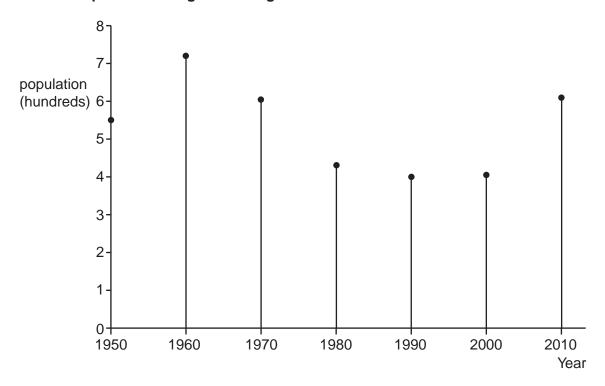
Table 1 for Question 6

Service provision in a shanty town (favela) area of São Paulo, Brazil, an NIC, in 2000 and 2010

	2000	2010
households with:	%	%
electricity	32	80
piped water	71	75
main sewers (sanitation)	11	51

Fig. 6 for Question 12

Population change in a village in a rural area in a LEDC 1950–2010



BLANK PAGE

Permission to reproduce items where third-party owned material protected by copyright is included has been sought and cleared where possible. Every reasonable effort has been made by the publisher (UCLES) to trace copyright holders, but if any items requiring clearance have unwittingly been included, the publisher will be pleased to make amends at the earliest possible opportunity.

University of Cambridge International Examinations is part of the Cambridge Assessment Group. Cambridge Assessment is the brand name of University of Cambridge Local Examinations Syndicate (UCLES), which is itself a department of the University of Cambridge.