

UNIVERSITY OF CAMBRIDGE INTERNATIONAL EXAMINATIONS General Certificate of Education Advanced Subsidiary Level and Advanced Level

GEOGRAPHY

Paper 2 Advanced Physical Options INSERT

9696/21 October/November 2010

1 hour 30 minutes

READ THESE INSTRUCTIONS FIRST

This Insert contains all the Figures and the Photograph referred to in the questions.

This document consists of **4** printed pages.



UNIVERSITY of CAMBRIDGE International Examinations

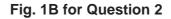
[Turn over

WWW_XTREMEPAPERS_NET

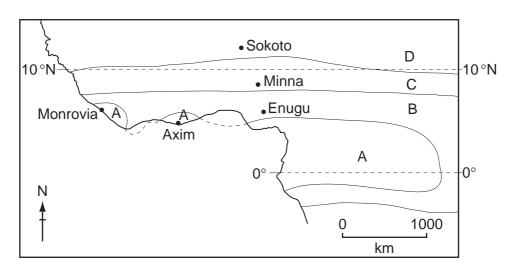
Fig. 1A for Question 2

station	Axim Monrovia A	Enugu B	Minna C	Sokoto D
number of wet (dry) months	10–12 (0–2)	9–10 (2–3)	7–9 (3–5)	4–6 (6–8)
mean annual rainfall (mm)	mainly > 2000	mainly > 1500	mainly > 1000	750-1000
vegetation and the second seco				
	tropical rainforest	seasonally humid forest	wet savanna	dry savanna

Rainfall and natural vegetation in part of West Africa



Map of the average duration of the wet (and dry) season in part of West Africa



Key

number of wet (dry) months A 10–12 (0–2) B 9–10 (2–3) C 7–9 (3–5) D 4–6 (6–8)

9696/21/INSERT/O/N/10

WWW_XTREMEPAPERS_NET

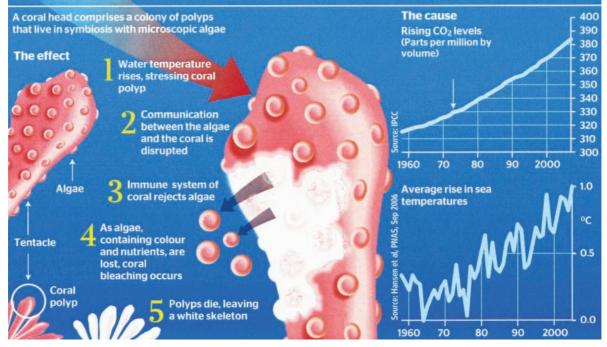
Fig. 2 for Question 4

3

Extract from a newspaper report on the future of coral reefs

Great Barrier Reef 'will be no more within two decades'

Coral bleaching



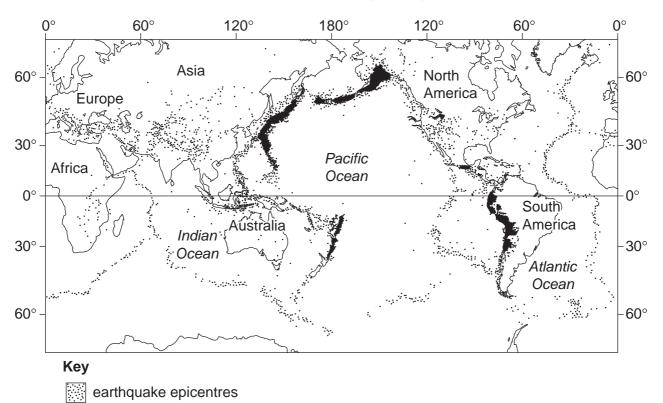
Frank Pope Oceans Correspondent

The Great Barrier Reef will be so degraded by warming waters that it will be unrecognisable within 20 years, an eminent marine scientist has said.

Charlie Veron, former chief scientist of the Australian Institute of Marine Science, told *The Times*: "There is no way out, no loopholes. The Great Barrier Reef will be over within 20 years or so." Once carbon dioxide had hit the levels predicted for between 2030 and 2060, all coral reefs were doomed to extinction, he said. "They would be the world's first global ecosystem to collapse. I have the backing of every coral reef scientist, every research organisation. I've spoken to them all. This is critical. This is reality."

9696/21/INSERT/O/N/10

VWW_XTREMEPAPERS_NET




Global distribution of earthquake epicentres

Fig. 3 for Question 6

Photograph A for Question 8

Landforms in the Sahara desert



Permission to reproduce items where third-party owned material protected by copyright is included has been sought and cleared where possible. Every reasonable effort has been made by the publisher (UCLES) to trace copyright holders, but if any items requiring clearance have unwittingly been included, the publisher will be pleased to make amends at the earliest possible opportunity.

University of Cambridge International Examinations is part of the Cambridge Assessment Group. Cambridge Assessment is the brand name of University of Cambridge Local Examinations Syndicate (UCLES), which is itself a department of the University of Cambridge.

9696/21/INSERT/O/N/10

RS_NET

WWW_XTREMEP