version 1.1



General Certificate of Education Advanced Level Examination

Geography

GEOG3

Unit 3 Contemporary Geographical Issues

Specimen paper for examinations in June 2010 onwards This question paper uses the <u>new numbering system</u> and <u>new AQA answer book</u>

For this paper you must have:

• an AQA 12-page answer book.

Time allowed

· 2 hours 30 minutes

Instructions

- Use black ink or black ball-point pen. Pencil should only be used for drawing.
- Write the information required on the front of your answer book. The **Examining Body** for this paper is AQA. The **Paper Reference** is GEOG3.
- Answer three options: one from each section. In Section C, you must not answer the same options as those chosen in Sections A and B.
- Use sketch maps, diagrams and specific examples, where appropriate.
- Do all rough work in your answer book. Cross through any work that you do not want to be marked.

Information

The marks for questions are shown in brackets.

- The maximum mark for this paper is 90.
- You will be marked on your ability to:
 - use good English
 - organise information clearly
 - use specialist vocabulary where appropriate.

Advice

• You are advised to spend about 45 minutes on each of **Sections A** and **B** and about 60 minutes on **Section C**.

GEOG3

Section A

Answer one option from this section.

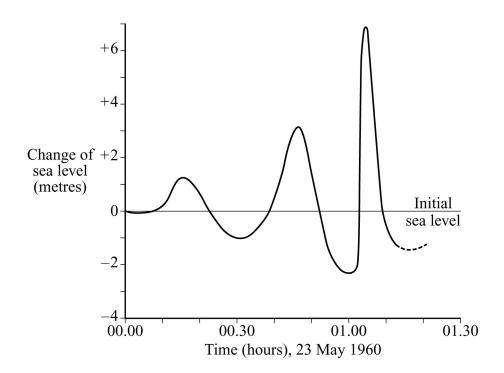
You must not answer the option that you will answer in Section C.

Option 1 Plate Tectonics and Associated Hazards

Total for this option: 25 marks

0 1 Study **Figure 1** which shows changes in sea level following a seismic event in the Pacific Ocean basin.

Comment on the changes in sea levels shown, and suggest why these changes illustrate the hazards associated with a tsunami. (7 marks)





0 2 Outline the causes of earthquakes.

(8 marks)

0 3Discuss the ways in which people and organisations respond to earthquakes and their
effects.(10 marks)

Option 2 Weather and Climate and Associated Hazards

Total for this option: 25 marks

04

Study Figure 2 which shows a synoptic chart of Western Europe and the north-east Atlantic.

Describe and suggest reasons for the differences in the weather experienced by stations A and B. (7 marks)

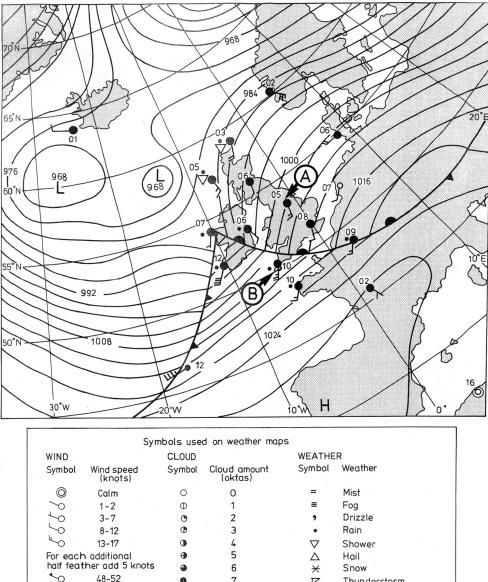


Figure 2

Symbol	Wind speed		CLOUD		
0	(knots)	Symbol	Cloud amount (oktas)	Symbol	Weather
	Calm	0	0	=	Mist
0	1-2	Φ	1	=	Fog
5	3-7	O	2	,	Drizzle
666	8-12	۲	3	•	Rain
5	13-17	0	4	∇	Shower
	additional	•	5	\triangle	Hail
	her add 5 knots	9	6	\star	Snow
^	48-52	0	7	K	Thunderstorm
		•	3	TEMPER	ATURE
		\otimes	Sky obscured usually by fog		shown by two digits and grees Celsius
		\boxtimes	Missing or doubtful data	(e.g. 05	= 5°Celsius)
					Warm front
Pressure is shown by isobars. These are lines joining places of equal pressure. They are				-	Cold front

- 0 5Explain the characteristic features of the weather associated with a winter anticyclone in
the British Isles.(8 marks)
- 06Evaluate the concept of the urban heat island.(10 marks)

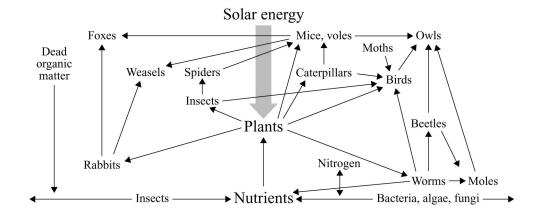
Option 3 Ecosystems: Change and Challenge

Total for this option: 25 marks

0 7 Study **Figure 3** which shows a food web.

Comment on the food web shown in **Figure 3**, including the variety of trophic levels illustrated. (7 marks)





- 08 Explain the characteristic features of a vegetation succession you have studied. *(8 marks)*
- 09 Evaluate the concept of biodiversity, and suggest why it is an issue about which people should be concerned. (10 marks)

End of Section A

5

Section B

Answer one option from this section.

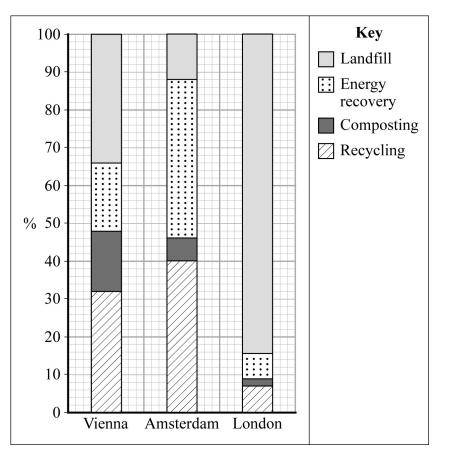
You must not answer the option that you will answer in Section C.

Option 4 World Cities

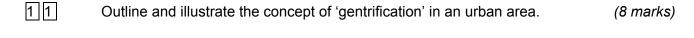
Total for this option: 25 marks

10 Study **Figure 4** which shows the ways in which three European cities manage their waste.

Describe the differences in the ways in which the cities manage their waste and comment on the different methods used. (7 marks)









Discuss the impacts of out-of-town centre retailing on urban areas. (10 marks)

Option 5 Development and Globalisation

Total for this option: 25 marks

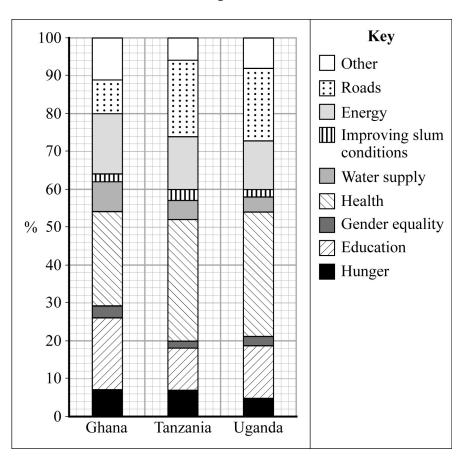
1 3

1 4

1 5

Study **Figure 5** which shows how foreign aid should be spent in three African countries in order to achieve the United Nations Millennium Development goals by 2015.

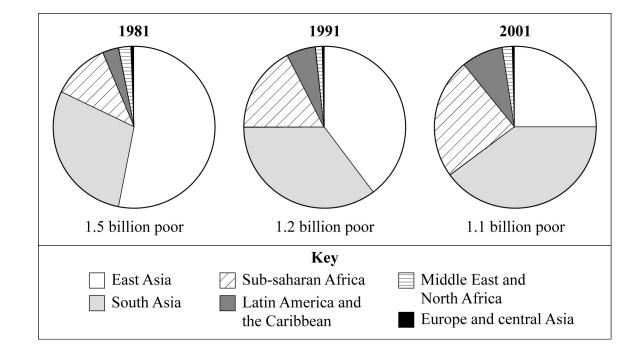
Comment on the similarities and differences in the ways in which foreign aid should be spent in the **three** countries shown. (7 marks)





Outline and illustrate the concept of 'the development continuum'. (8 marks)

With reference to **one or more** specific examples, discuss the reasons for the groupings of nations. *(10 marks)*



Option 6 Contemporary Conflicts and Challenges

16 Study **Figure 6** which shows the number and distribution of people living in poverty in each of 1981, 1991 and 2001.

Describe the changes illustrated in Figure 6.

(7 marks)

Total for this option: 25 marks

Figure 6

1 7 Outline the causes of poverty in the world.

(8 marks)

1 8Discuss the role of international agencies such as the United Nations in addressing
poverty on a global scale.(10 marks)

End of Section B

Section C

Answer one option from this section.

You must not answer the option answered in either Section A or Section B.

Note to Candidate

You should bear in mind that the essay questions below are synoptic in nature. In your response to these questions you are required to show your knowledge and understanding of different aspects of geography, the connections between these different aspects and, where relevant, of human perspectives upon geographical themes and issues.

Option 1 Plate Tectonics and Associated Hazards

19 'The extent to which tectonic processes represent hazards depends on when and where they are experienced.'

Discuss this statement.

Option 2 Weather and Climate and Associated Hazards

20 Critically evaluate the possible effects of the phenomenon known as 'global warming' and suggest possible responses to them. (40 marks)

Option 3 Ecosystems: Change and Challenge

2 1 'There has been debate over the present-day characteristics of the biome of tropical regions. For some they are viewed as a natural response to the climate of the areas, whereas for other they are regarded as a product of human interference.'

Discuss this statement in the context of the tropical biome you have studied. (40 marks)

Option 4 World Cities

2 2 'Urban problems are the same the world over and require the same solutions.'

To what extent do you agree with this view?

(40 marks)

Option 5 Development and Globalisation

Discuss the roles and relative importance of transnational corporations (TNCs) and newly industrialising countries (NICs) in the changing global economy. (40 marks)

Option 6 Contemporary Conflicts and Challenges

2 4 For a conflict over the use of a local resource, analyse the causes of the conflict and assess the extent to which it has been/can be resolved to the satisfaction of all those concerned.

(40 marks)

END OF QUESTIONS

ACKNOWLEDGEMENT OF COPYRIGHT-HOLDERS AND PUBLISHERS

Permission to reproduce all copyright material has been applied for. In some cases, efforts to contact copyright-holders have been unsuccessful and AQA will be happy to rectify any omissions of acknowledgements in future papers if notified.

Copyright $\ensuremath{\textcircled{}}$ 2009 AQA and its licensors. All rights reserved.

(40 marks)